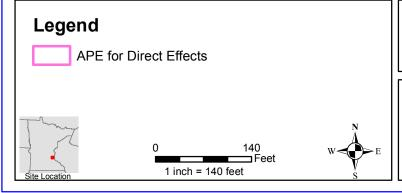


Map adapted from Sanborn Fire Insurance Map; St. Paul, Ramsey County, Minnesota.



1969 Sanborn Map

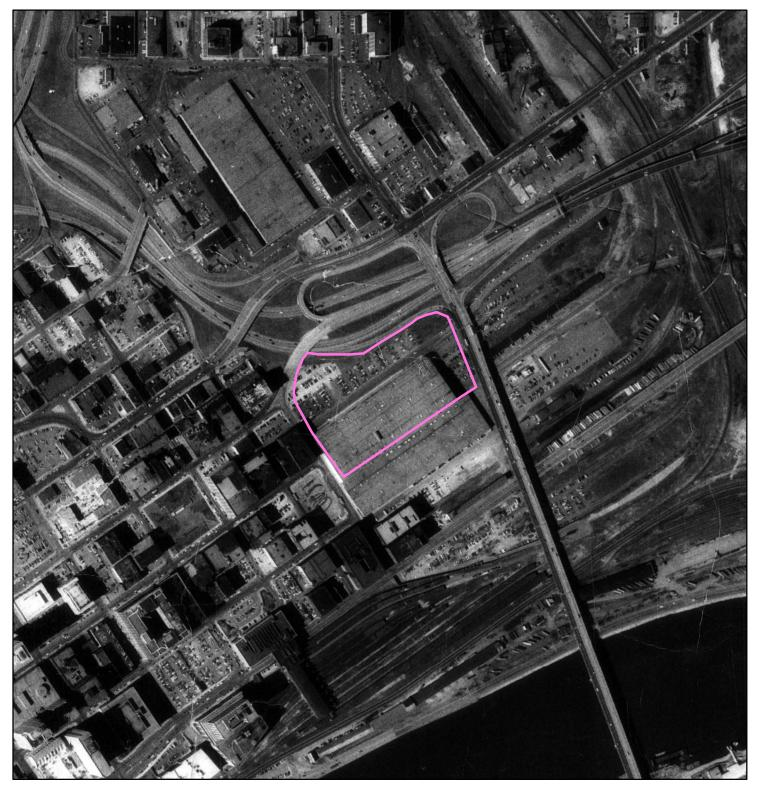
Diamond Products Site Assessment St. Paul, Ramsey County, Minnesota



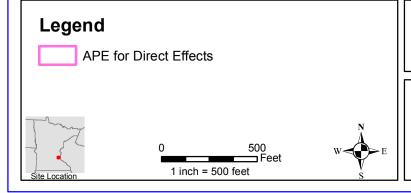
Figure 4

File: Sanborn.mxd Summit Proj. No.: 1686-0002 Plot Date: 07-05-11

Arc Operator: JCJ Reviewed by: LSHO



Map adapted from 1978 aerial from Diamond Products Phase I ESA Report



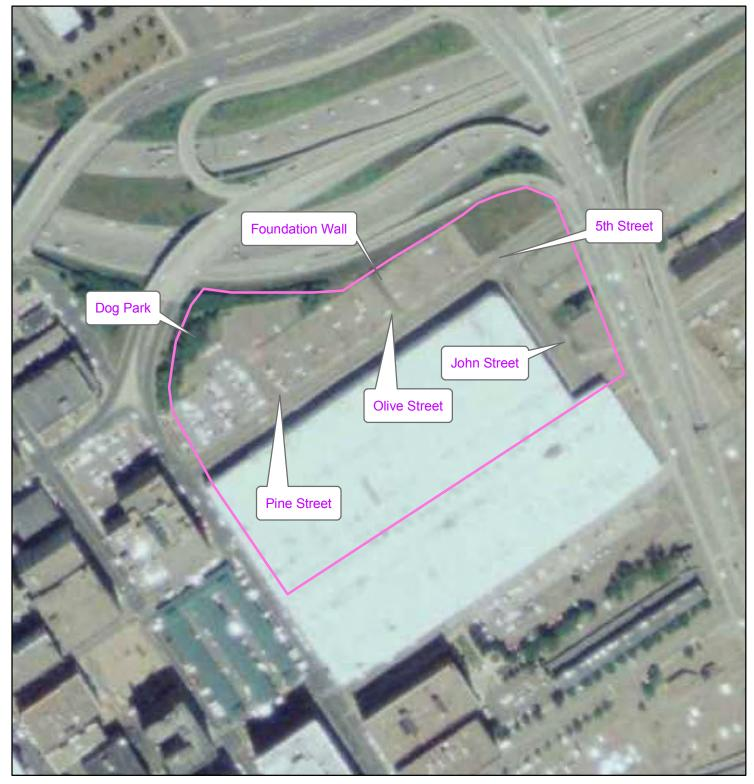
1978 AERIAL

Diamond Products Site Assessment St. Paul, Ramsey County, Minnesota

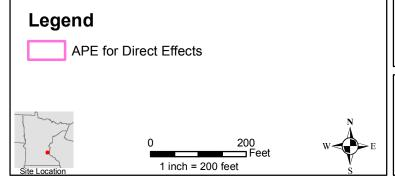


Figure 5

File: Fig5_1978 aerial Summit Proj. No.: 1686-0002 Plot Date: 07-05-11 Arc Operator: JCJ Reviewed by: LSHO



Map adapted from USDA FSA NAIP Orthophoto, 2009; Ramsey County, Minnesota.



VISUAL ASSESSMENT RESULTS -ARCHAEOLOGY Diamond Products Site Assessment

St. Paul, Ramsey County, Minnesota



Figure 6

File: Fig6_Assessment_Results Summit Proj. No.: 1686-0002 Plot Date: 07-05-11

Arc Operator: JCJ Reviewed by: LSHO