VISION

The north end of Iris Park will serve as welcoming gateway from Univeristy Avenue into this quiet green oasis. Enhancements will contribute to the attractiveness and usefulness of the park with an emphasis on:

- increased visibility and identity for the park
- improving accessiblity
- fostering desired activities




TRANSITIONAL STYLE







STREAMLINED FORMS
TRADITIONAL WARM MATERIALS
WOOD and STONE and COLORED CONCRETE







DESIGN STYLE







- Railroad Whimsy
- Trolley parks built in the late 1800s and early 1900s by trolley companies to draw business on the weekends
- World's Fair concept of fixed amusement park 1851 celebration of the industrial achievements of the nations of the world – designed to educate and entertain

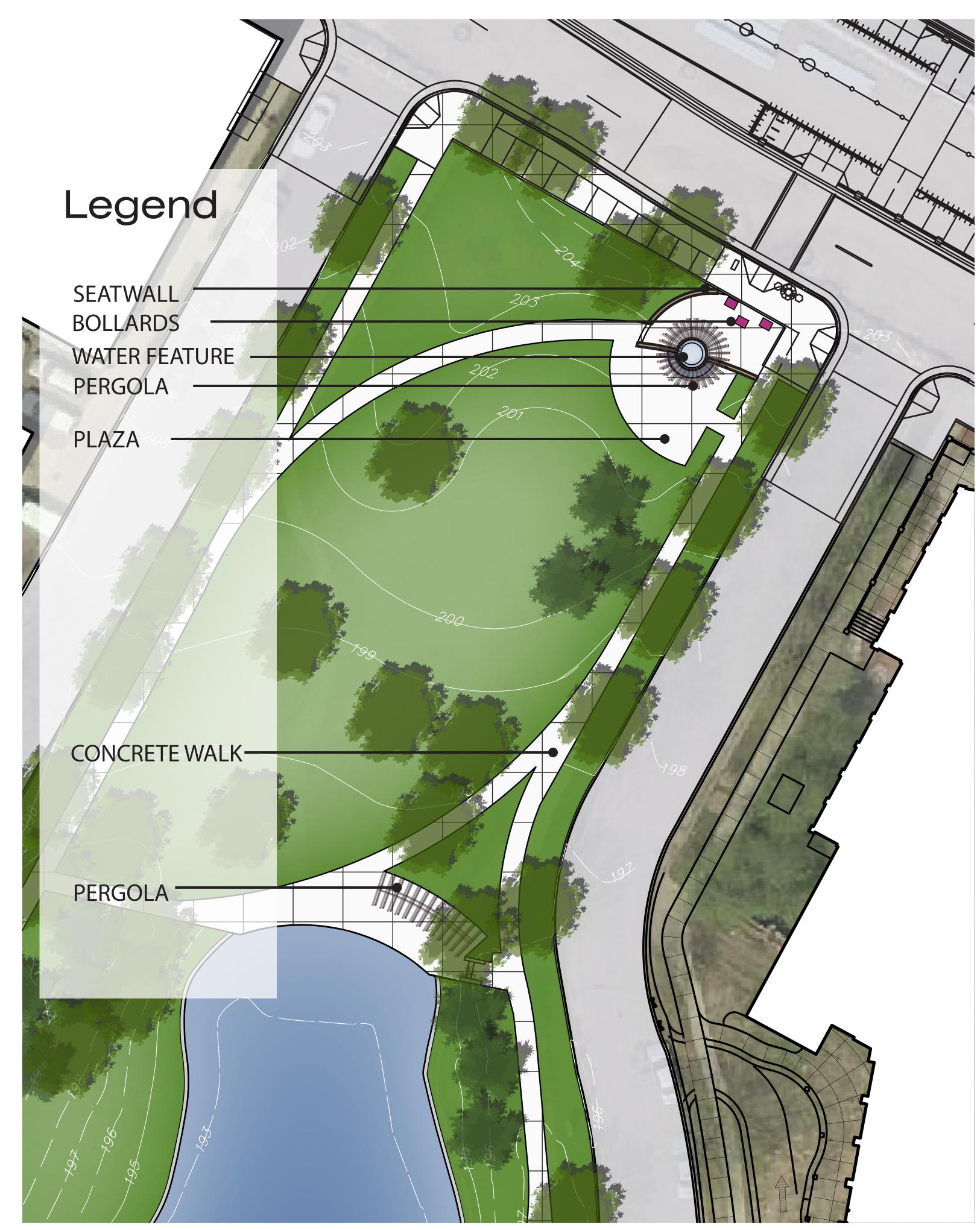








CONCEPTUAL PLAN A










CONCEPTUAL PLAN A

Design Advisory Committee Meeting #2
January 15, 2014







- Historical: Neighborhood shaped around former Lake Iris
- Natural draw of people to water pulls people in –unites us
- Undulating, crashing, merging, shaping
- Ripple effect gradually expending influence or effect making positive change in the community this is our first park improvement along the green line – use it as a demonstration in making University more people and pedestrian friendly – improving economic, social and environmental conditions





CONCEPTUAL PLAN B

Design Advisory Committee Meeting #2
January 15, 2014







CONCEPTUAL PLAN B

Design Advisory Committee Meeting #2
January 15, 2014

discussion



- Style
- Materials
- Circulation
- Spaces