
## Looking North, vegetation and rip rap north of Area C











### Looking East, exposed concrete and metal along western base of Area C









### Looking East, exposed concrete and metal along western base of Area C











### Looking East, exposed concrete fill along western base and top of Area C












### Looking North/East, exposed concrete and soil control measures on top of western slope











### Looking West/South, vegetation and scrap metal/debris on Mississippi River shore











### Looking North, exposed concrete and soil stability along southern slope











### Looking North, exposed fill material along southern base and slope











### Looking West, exposed soil control and fill material on southern slope base







# Looking South, fence line along southern edge of Ford property











# Looking South, storage parking lot of Area C, with fill station











## Looking South/East, storage parking lot of Area C, with fill station










### Storage parking lot, views of central, western edge, and SE corner











## Looking East, southern edge of storage parking lot











### Looking West/North, central and eastern edge of storage parking lot











### Looking North, fill station barriers and storage/piping on north end of storage parking lot











### Looking South/North, fill station barriers and piping on north end of storage parking lot











### Looking North, barriers and fence line on north end of storage parking lot











### Looking South, fence line on south end of storage parking lot











### Looking Northeast, debris and electric manhole on northeast corner of storage parking lot







### Looking South/Southeast, fence line along southern edge of Ford property







### Looking East/North, view of fence from Hidden Falls Park property











### Looking North/East, view of fence from Hidden Falls Park property











### Looking North, view of fence from Hidden Falls Park property









### Looking North, view of fence end and barrier concrete along Mississippi River shore











# Looking South/Southeast, exposed Drums 3 and 4 on southern slope





