2008 Proposed Capital Improvement Budget and Program



CITY OF SAINT PAUL

Mayor Christopher B. Coleman





Photo and Design Credits

The cover features a few of the many projects related to the Invest Saint Paul Initiative, a collaborative effort between City and private resources to ensure that all Saint Paul communities are successful in the areas of education, public safety, economy, environment, quality infrastructure, and the soul of Saint Paul.

Photo Credits:


- Second Shift Initiative (center left): Three youth commissioners stand outside the chambers of the House of Representatives Early Childhood Education Committee when Mayor Coleman, youth, and others testified in support of public funding for neighborhood bus circulators. Photo courtesy of Parks and Recreation.
- Housing along Mississippi River (top right): New housing development constructed along St. Paul's Upper Landing. Photo Courtesy of Riverfront Corporation.
- Lower Phalen Creek (upper right): The Bruce Vento Nature Sanctuary is an effort to reclaim a former rail yard on the Mississippi River floodplain just east of downtown Saint Paul and transform it into a city park and natural area. Photo courtesy of Sarah Clark.
- Grand Old Day parade (lower right): The Upper Midwest's largest one day festival held annually on historic Grand Avenue. Photo courtesy of Geoffrey George and the Grand Avenue Business Association.
- Apprentice Opportunities Pilot Project (bottom right): The mission of the Apprenticeship Opportunities Pilot Project is to assist women, people of color, underemployed adults, and high school youth to access career opportunities in the construction trades through the apprenticeship system. Photo courtesy of the YWCA St. Paul.

Cover design and layout by Joan Chinn, Graphic Designer, City of St. Paul

TABLE OF CONTENTS

		PAGE
MAYOR'S	MESSAGE	2
BUDGET S	JMMARY	
	By Financing Source Financing Sources by Department Allocation of Funds by Department and Project Type Proposed Spending by Department - Pie Chart Subset of CIB Financing Sources	6 8
	All Projects ListProjects by Financing Source	18
PROJECT I	DETAIL SHEETS	
	Fire and Safety Services General Government Accounts (Office of Financial Services) Technology & Cable Parks and Recreation Planning and Economic Development Police Public Works Safety & Inspections	42 43 69 83
CIB COMM	TTEE REPORT	
	Report Number Forty of the Saint Paul Long-Range Capital Improvement Budget Committee	126
APPENDIX A B C	2008 Proposals: Submitted, CIB Committee Recommended, Mayor Proposed	140
PROJECT IN	DEX	149

MAYOR'S MESSAGE



390 City Hall 15 West Kellogg Boulevard Saint Paul, Minnesota 55102-1658 Telephone: (651) 266-8510 Facsimile: (651) 266-8513

August 14, 2007

Honorable Councilmembers:

I am pleased to transmit to you my 2008 Proposed Capital Improvement Budget. The 2008 budget totals \$67,632,000, and funds strategic investments in the City's infrastructure, neighborhoods, and commercial corridors. The proposed budget is very similar to the Capital Improvement Budget Committee's recommendations, with some notable changes. My recommendations finance the Jimmy Lee Recreation Center/Oxford Pool Redevelopment project in 2008 with long-term leasing that better matches the expected life of the facility, provides additional funding for Library and Parks & Recreation facilities improvements, plans for future funding of Fire Station 1 and 10 and Headquarters, and plans for future technology infrastructure repairs and upgrades. The 2008 budget recommends \$12.5 million in street improvement bonds and \$9 million in capital improvement bonds.

I would like to thank the Capital Improvement Budget Committee members for the difficult task of making recommendations. I would also like to thank the district council representatives for serving on task forces to review and rank project proposals. They have shown real dedication to their City through the many hours spent on this process.

I look forward to working with you on finalizing a 2008 Capital Improvement Budget that best meets the needs of the Saint Paul citizens.

Sincerely,

Christopher B. Coleman

Chertha D. Coleman

BUDGET SUMMARY

BUDGET SUMMARY

By Financing Source

	2003 ADOPTED	2004 ADOPTED	2005 ADOPTED	2006 ADOPTED	2007 ADOPTED	2008 PROPOSED
LOCAL GENERAL OBLIGATION BONDS						
Capital Improvement Bonds	19,000,000	17,655,000	19,000,000	11,000,000	11,000,000	8,960,000
Capital Improvement Bonds Prior Year	0	0	391,000	0	0	0
Interest Earnings on Bonds	1,000,000	1,000,000	950,000	700,000	700,000	700,000
Special Assessment Bonds	2,543,000	2,065,000	2,065,000	0	0	0
Street Improvement Bonds	0	0	0	12,500,000	12,500,000	12,500,000
SUBTOTAL	22,543,000	20,720,000	22,406,000	24,200,000	24,200,000	22,160,000
OTHER LOCAL FINANCING SOURCES						
Assessments	1,613,000	1,021,000	1,027,000	1,643,000	1,112,000	717,000
Housing Redevelopment Authority	5,000,000	5,000,000	5,000,000	0	0	0
Long Term Leasing	0	0	0	0	0	3,601,000
Ramsey County	0	750,000	961,000	135,000	640,000	1,550,000
Metropolitan Council	0	0	0	0	300,000	0
Parking and Transit Fund 130	100,000	0	0	0	0	0
Private	2,500,000	5,000,000	0	0	0	0
Public Improvement Aid	770,000	700,000	700,000	60,000	60,000	60,000
ROW Fund 225	0	0	0	1,631,000	0	0
Sales Tax - 1/2 % City portion	13,100,000	13,669,000	13,873,000	14,535,000	14,220,000	15,600,000
Sales Tax Interest Earnings	949,000	495,000	481,000	565,000	601,000	670,000
Sales Tax Loan Repayments	1,335,000	679,000	922,000	1,480,000	922,000	977,000
Sales Tax-prior years	0	995,000	1,269,000	2,400,000	0	0
Sewer Revenue Bonds	5,852,000	5,969,000	6,088,000	6,210,000	6,334,000	6,461,000
Sewer Utility Fund	2,000,000	0	0	0	0	0
Sanitary Sewer Fees	2,224,000	2,293,000	2,365,000	2,348,000	2,403,000	2,461,000
STAR Bonds	0	0	0	25,000,000	0	0
Sewer Availability Charge	120,000	120,000	120,000	0	0	0
Tax Increment Financing	1,500,000	2,700,000	2,500,000	2,500,000	2,500,000	0
Other	20,000	0	100,000	0	0	0
SUBTOTAL	37,083,000	39,391,000	35,406,000	58,507,000	29,092,000	32,097,000

BUDGET SUMMARY

By Financing Source

<u>-</u>	2003 ADOPTED	2004 ADOPTED	2005 ADOPTED	2006 ADOPTED	2007 ADOPTED	2008 PROPOSED
STATE GRANTS AND AIDS						
Municipal State Aid MN Department of Transportation State of Minnesota Grants	7,500,000 50,000 3,500,000	5,000,000 0 9,000,000	5,000,000 0 4,000,000	6,000,000 0 0	6,000,000 1,215,000 110,000	6,000,000 1,000,000 0
SUBTOTAL	11,050,000	14,000,000	9,000,000	6,000,000	7,325,000	7,000,000
FEDERAL GRANTS AND AIDS						
CDBG Entitlement and Program Income CDBG Entitlement and Program Income Prior Year Federal Bridge/RR Bonds TEA21 (new ISTEA) Federal Discretionary	7,382,000 0 0 1,000,000 0	7,250,000 604,000 0 1,000,000 0	7,640,000 767,000 0 6,500,000 0	6,500,000 0 0 540,000 0	6,500,000 0 440,000 1,100,000 0	6,200,000 0 0 0 175,000
SUBTOTAL	8,382,000	8,854,000	14,907,000	7,040,000	8,040,000	6,375,000
TOTAL	79,058,000	82,965,000	81,719,000	95,747,000	68,657,000	67,632,000

	2003 ADOPTED	2004 ADOPTED	2005 ADOPTED	2006 ADOPTED	2007 ADOPTED	2008 PROPOSED
SAFETY AND INSPECTIONS	ADOPTED	ADOPTED	ADOPTED	ADOPTED	ADOPTED	PROPOSED
Community Development Block Grant	0	200,000	200,000	200,000	200,000	500,000
SUBTOTAL	<u>0</u>	200,000	200,000	200,000	200,000	500,000
SOBIOTAL		200,000	200,000	200,000	200,000	300,000
GENERAL GOVERNMENT ACCOUNTS (Ofc of Fin Srvcs)						
Capital Improvement Bonds	1,265,000	1,300,000	1,670,000	1,834,000	1,802,000	2,048,000
Capital Improvement Bonds-prior year	0	0	391,000	0	0	0
City Sales Tax - 1/2% City Portion	8,100,000	8,669,000	9,873,000	13,185,000	15,200,000	15,600,000
City Sales Tax Interest Earnings	949,000	495,000	481,000	565,000	612,000	670,000
City Sales Tax Loan Repayments	1,335,000	679,000	922,000	1,480,000	916,000	977,000
City Sales-prior years	0	995,000	1,269,000	2,400,000	0	0
CIB Bond Interest Earnings	1,000,000	1,000,000	950,000	700,000	700,000	700,000
Public Saftey Bonds	0	0	0	0	70,000	0
Street Improvement Bonds	0	0	0	170,000	170,000	170,000
SUBTOTAL	12,649,000	13,138,000	15,556,000	20,334,000	19,470,000	20,165,000
PUBLIC WORKS						
Assessments	1,613,000	1,021,000	1,027,000	1,643,000	1,112,000	717,000
Capital Improvement Bonds	8,872,000	9,353,000	9,954,000	660,000	1,426,000	1,914,000
City Sales Tax - 1/2% City Portion	0	0	0	350,000	0	0
Federal Bridge/RR Bonds	0	0	0	0	440,000	0
Federal Discretionary	0	0	0	0	0	175,000
TEA-21 (Transportation Equity Act)	1,000,000	1,000,000	6,500,000	540,000	1,100,000	0
Metropolitan Council	0	0	0	0	300,000	0
Minnesota Department of Transportation	50,000	0	0	0	615,000	1,000,000
Municipal State Aid	7,500,000	5,000,000	5,000,000	6,000,000	6,000,000	6,000,000
Other	20,000	0	0	0	0	0
Parking and Transit Fund 130	100,000	0	0	0	0	0
Public Improvement Aid	740,000	670,000	670,000	30,000	30,000	30,000
Ramsey County	0	750,000	961,000	135,000	440,000	1,550,000
ROW Fund 225	0	0	0	1,631,000	0	0
Sewer Utility	2,000,000	0	0	0	0	0
Sewer Availability Charge	120,000	120,000	120,000	0	0	0
Sewer Revenue Bond Proceeds/Interest	5,852,000	5,969,000	6,088,000	6,210,000	9,334,000	6,461,000
Sanitary Sewer Fees	2,224,000	2,293,000	2,365,000	2,348,000	2,403,000	2,461,000
Special Assessment Bonds	2,543,000	2,065,000	2,065,000	0	0	0
State of Minnesota Grants	1,500,000	4,000,000	4,000,000	0	110,000	0
Street Improvement Bonds	0	0	0	12,330,000	12,330,000	12,330,000
SUBTOTAL	34,134,000	32,241,000	38,750,000	31,877,000	35,640,000	32,638,000

	2003	2004	2005	2006	2007	2008
DOLLOS	ADOPTED	ADOPTED	ADOPTED	ADOPTED	ADOPTED	PROPOSED
POLICE Opide I because and Banda	0	0	0	4 775 000	•	400.000
Capital Improvement Bonds	0	0	0	1,775,000	0	100,000
Public Safety Bonds	0	<u>0</u>	0	0	10,515,000	0
SUBTOTAL	0	<u> </u>	0	1,775,000	10,515,000	100,000
FIRE AND SAFETY SERVICES						
Capital Improvement Bonds	0	0	3,673,000	350,000	0	0
SUBTOTAL	0	0	3,673,000	350,000	0	0
<u>LIBRARIES</u>						
Capital Improvement Bonds	3,297,000	0	0	0	0	0
SUBTOTAL	3,297,000	0	0	0	0	0
PARKS AND RECREATION						
Capital Improvement Bonds	5,516,000	6,702,000	3,503,000	6,381,000	3,008,000	4,898,000
Community Development Block Grant	1,482,000	0	890,000	0	106,000	788,000
Community Development Block Grant-prior year	0	604,000	367,000	0	1,775,000	0
Long Term Leasing	0	0	0	0	0	3,601,000
Other	0	0	100,000	0	0	0
Private	2,500,000	5,000,000	0	0	0	0
Public Improvement Aid	30,000	30,000	30,000	30,000	30,000	30,000
State of Minnesota Grants	2,000,000	5,000,000	0	0	0	0
SUBTOTAL	11,528,000	17,336,000	4,890,000	6,411,000	4,919,000	9,317,000
PLANNING AND ECONOMIC DEVELOPMENT						
Capital Improvement Bonds	50,000	300,000	200,000	0	0	0
Capital Improvement Bonds-prior year	0	0	0	0	0	0
City Sales Tax - Neighborhood Account	5,000,000	5,000,000	4,000,000	1,000,000	0	0
Community Development Block Grant	5,900,000	7,050,000	6,550,000	6,300,000	6,194,000	4,912,000
Community Development Block Grant - prior year	0	0	400,000	0	0	0
Housing Redevelopment Authority	5,000,000	5,000,000	5,000,000	0	0	0
STAR Bonds	0	0	0	25,000,000	0	0
Tax Increment Financing	1,500,000	2,700,000	2,500,000	2,500,000	2,500,000	0
SUBTOTAL	17,450,000	20,050,000	18,650,000	34,800,000	8,694,000	4,912,000
TOTAL	79,058,000	82,965,000	81,719,000	95,747,000	79,438,000	67,632,000

BUDGET SUMMARY

Allocation of Funds by Department and Project Type

2007 ADOPTED

2008 PROPOSED

PARKS AND RECREATION		6.2%		13.8%
Bicycle and Trail Facilities	147,000	3.0%	250,000	2.7%
Bridge Improvements	0	0.0%	652,000	7.0%
Building Improvements	3,275,000	66.6%	4,950,000	53.1%
Park/Playground Improvements	1,097,000	22.3%	2,495,000	26.8%
Regional Park Improvements	50,000	1.0%	620,000	3.8%
Tree Planting	350,000	7.1%	350,000	3.8%
Total	4,919,000		9,317,000	
PUBLIC WORKS		44.9%		48.3%
Bicycle and Trail Facilities	1,975,000	5.5%	188,000	0.6%
Bridge Improvements	1,490,000	4.2%	3,300,000	10.1%
Building Improvements	50,000	0.1%	30,000	0.1%
Contingency: Specified/Unspecified	149,000	0.4%	300,000	0.9%
Sewer Improvements	11,737,000	32.9%	8,922,000	27.3%
Sidewalk and Alley Improvements	1,844,000	5.2%	1,333,000	4.1%
Street and Lighting Improvements	16,795,000	47.1%	18,125,000	55.5%
Traffic Signals and Channelization	400,000	1.1%	440,000	1.3%
Transportation Studies	1,200,000	3.4%	0	0.0%
Total	35,640,000		32,638,000	
FIRE and SAFETY SERVICES		0.0%		0.0%
Building Improvements	0	0	0	0.0%
Technology Infrastructure	0	o l	0	0.0%
Total	0	0	0	0.070
SAINT PAUL POLICE		13.2%		0.1%
Building Improvements	10,515,000	100.0%	100,000	100.0%
Total	10,515,000	100.070	100,000	100.070

BUDGET SUMMARY

Allocation of Funds by Department and Project Type

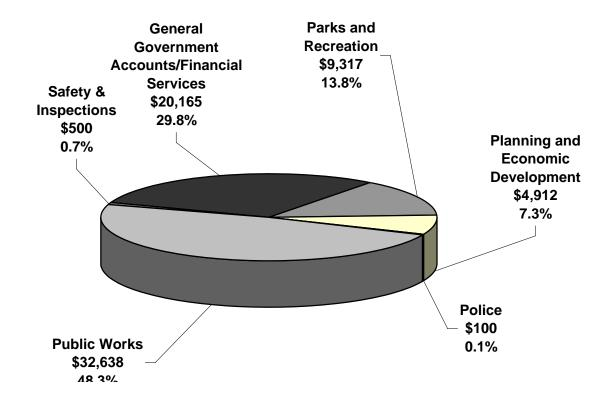
2007 ADOPTED

2008 PROPOSED

SAFETY AND INSPECTIONS		0.3%		0.7%
Building Demolition Total	200,000 200,000	100.0%	500,000 500,000	100.0%
PLANNING and ECONOMIC DEVELOPMENT		10.9%		7.3%
Building Improvements Economic Development - Commercial Improvements Economic Development - Residential Improvements Total	0 3,500,000 5,194,000 8,694,000	0.0% 40.3% 59.7%	275,000 700,000 3,937,000 4,912,000	5.6% 14.3% 80.2%
OFFICE OF TECHNOLOGY & CABLE		0.0%		0.0%
Technology Infrastructure Economic Development - Residential Improvements Total	0 0 0	0.0% 0.0%	0 0 0	0.0% 0.0%
GENERAL GOVERNMENT ACCOUNTS		24.5%		29.8%
Bond Sale/Discount/Admin Expenses Building Improvements Contingency: Specified/Unspecified Sales Tax - 1/2% City - CvcCtr,Neighborhood,Cultural Total	1,070,000 1,500,000 172,000 16,728,000 19,470,000	5.5% 7.7% 0.9% 85.9%	1,000,000 1,668,000 250,000 17,247,000 20,165,000	5.0% 8.3% 1.2% 85.5%
	79,438,000		67,632,000	

2008 Capital Improvement Budget Proposed Spending by Department

Department	Amount (in thousands)	% of Total
General Government Accounts/Financial Services	\$20,165	29.82%
Parks and Recreation	\$9,317	13.78%
Planning and Economic Development	\$4,912	7.26%
Police	\$100	0.15%
Public Works	\$32,638	48.26%
Safety & Inspections	\$500	0.74%
Total:	\$67,632	100.00%



Capital Improvement Bonds	Proposed		Tentative	
Title	2008	2009	2010	2011
Bond Sale Costs	130	130	130	130
CIB Contingency	250	250	250	250
Outdoor Court Restoration Program	251	251	251	251
Prks & Rec Grant Prep/Preliminary Design Investigations	30	30	30	30
Citywide Tree Planting Program	350	350	350	350
Citywide Long-Term Capital Maintenance Program	1,668	1,832	1,500	1,500
Childrens Outdoor Play Area Improvements	250	250	250	250
Asphalt Restoration and Replacement Program	250	250	250	250
Wabasha Bridge Shortfall	300	0	0	0
Signal Enhancements/Traffic Channelization Program	100	100	100	100
Signal Installation Program	45	45	45	45
Traffic Calming Program	50	50	50	50
Pedestrian Traffic Safety Program	50	50	50	50
Railroad Crossing Safety Improvements	10	10	10	10
Citywide Lighting Improvements Program	25	25	25	25
Bicycle Facilities Program	30	30	30	30
Safe Routes to School Program	37	50	50	50
Park and Library Facility Maintenance	1,000	0	500	500
South Wabasha "Green" Stairway Reconstruction	60	0	200	170
Edgcumbe Road Bridge No. L8804 Replacement	0	110		
Wheelock Parkway Bridge No. 90396 Replacement	0	240		
Phalen Arcarde Park	580	0		
Rice Street Bridge 9470 Replacement	310	0		
Bruce Vento Nature Sanctuary Development Phase II	0	620		
Kellogg Blvd Bridge No. 92797 & 92798 Replacement	40	0		300
Robert Street Stairway Replacement	40	0		
Lexington Bikeway and Bridges	0	200	250	
National Great River Park Master Plan	250	0		
Palace Recreation Center Renovation/Addition	40	0		
Midtown Greenway - St. Paul Extention (Phase I & II)	809	1,213	1,134	1,701
Harriet Island Regional Park TEA 21 Match	620	0		
Community Warning System	0	828		
Hamline Hague Tot Lot/Sitework	280	0		
Phalen Park Historic Arch Bridge Restoration	652	941		
Trillium Site Development	305	0		
Raymond Avenue Traffic Calming	0	225		
Central District Patrol Station	50	0		
Furness Linear Park Extention and Improvements	0	683		
Uninterrupted Power Supply System	50	0		

Capital Improvement Bonds (continued)	Proposed		Tentative	
	2008	2009	2010	2011
Invest St. Paul: Small Business Assistance Program	0	300		
Albert Street Bicycle Route Connection	8	0		
Como Woodland Outdoor Classroom	40	0		
Como Park Aquatic Facility			1,938	2,282
Highland Pool and Bath House Renovation			790	1,137
Fitzgerald Park			100	0
Trillium Site Development			1,178	0
Technology Needs			500	500
Available for Other Projects			1,039	1,039
Total recommended for CIB funds	8,960	9,063	11,000	11,000

Street Improvement Bonds	Proposed		Tentative	
Title	2008	2009	2010	2011
Bond Sale Costs	170	170	170	170
Local Street, Alley, Sewer & Lighting Improvements	163	163	163	163
Sidewalk Reconstruction Program	675	675	675	675
Residential Street Vitality Paving Program	11,492	11,492	11,492	11,492
Total recommended for Street Bonds Funds	12,500	12,500	12,500	12,500

Community Development Block Grant (CDBG)		sed	Tentative		
Title	2008	2009	2010	2011	
Home Improvement Plus	150	150			
Neighborhood Revitalization Fund	500	500			
Economic Development Fund	200	200			
Baker Play Area	352	0			
East Side Home Improvement Revolving Loan Fund	400	400			
Holly Tot Lot	0	257			
Vacant & Hazardous Building Demolition	500	500			
Frogtown Facelift Home Loan Rehab Program	200	200			
St. Clair Play Area	0	373			
Frogtown Flexible Fund for Housing Redevelopment	150	150			
Invest St. Paul: Commercial Corridor and Citywide Econ. Dev.	500	500			
Invest St. Paul: Community Collaboration for Home Ownership	500	500			
West Minnehaha Play Area	87	166			
Invest St. Paul: Housing Real Estate Dev. Fund	506	506			
Hancock Play Area	0	230			
Invest St. Paul: Home Purchase and Rehab. Fund	1,000	1,000			
Arlington Recreation / Merrick Community Center	349	0			
Sparc Deferred Loan Program	250	250			
Riverview Commercial Club Site Reconstruction	275	0			
Home Improvement Lending Program	281	318			
Total recommended for CDBG funds	6,200	6,200	6,200	6,200	

Municipal State Aid (MSA)	Propos	sed	Tent ative		
Title	2008	2009	2010	2011	
Municipal State Aid Contingency	300	300	300	300	
Signal Installation Program	105	105	105	105	
Railroad Crossing Safety Improvements	40	40	40	40	
Kellogg Blvd Bridge No. 92797 & 92798 Replacement	0	0	657	818	
Lexington Bikeway and Bridges	150	250	250		
Midtown Greenway - St. Paul Extension (Phase I & II)	400	0			
Rice Street and Maryland Avenue Intersection Redesign	500	100			
Selby Avenue Reconstruction (Phase III) Kent to Arundel	915	0			
Maryland Avenue - Phalen Village Left Turn Lanes	40	100	500		
West Winnifred Street Lights	203	0			
Payne Avenue Reconsstruction and Streetscape	1,250	0			
Victoria Street Reconstruction - Maryland to Arlington	0	1,041			
Kellogg Blvd & John Ireland Blvd - Turn Lanes and Bike Lane	0	310			
Pierce Butler East Extension (Phase I)	1,902	3,000			
Snelling Avenue Green Street Planning	45	0			
6th Street Improvements - Maria to Sinnen	0	754			
Ayd Mill Road Ramp from I-35E	150	0			
Available for Other Projects			4,148	4,737	
Total recommended for MSA funds	6,000	6,000	6,000	6,000	

Public Improvement Aid (PIA)	Propos	ed	Tentative			
Title	2008	2009	2010	2011		
Parks & Recreation Design Costs	30	30	30	30		
Real Estate Division Design Services	30	30	30	30		
Total for PIA funds	60	60	60	60		

Other Financing	Propo	sed	Tentat	ive
Title	2008	2009	2010	2011
Jimmy Lee Recreation Center/Oxford Pool Redevelopment	3,601	0	0	0
Library/Rec Center Facility	0	0	10,000	8,000
Fire Station 1 & 10/HQ	0	12,000	0	0
Port Security Protection System	405	0	0	0
Total for Other Financing	3,601	12,000	10,000	8,000

All Project List

•	•	Shading reflects	s changes from	previous phase in	the process	(Dollars ir	thousands)
		All Proje Submissi		CIB Con Recommen		Mayor Propos	
Log No.	Proposal Title	2008	2009	2008	2009	2008	2009
CF-0101766	Community Plaza for District 1	444	617	0	0	0	0
CF-0101814	Henry Park Site Work & Building Demolition	60	22	0	0	0	0
CF-0101829	Materials Management Garage Addition	250	0	0	0	0	0
CF-0101830	Materials Management Interior Renovation	225	0	0	0	0	0
CF-0201768	Hamline Hague Tot Lot/Sitework	280	0	280	0	280	0
CF-0201772	Harriet Island Regional Park TEA 21 Match	620	0	620	0	620	0
CF-0201804	Furness Linear Park Extension and Improvements	315	368	0	683	0	683
CF-0201848	Prosperity Heights Recreation Center	60	0	0	0	0	0
CF-0301323	Bluff Park, Phase 2	133	0	0	0	0	0
CF-0301743	Baker Play Area	41	311	352	0	352	0
CF-0301764	Castillo Park Redevelopment	95	790	0	0	0	0
CF-0401785	Bruce Vento Nature Sanctuary Stair Connection	0	620	0	620	0	620
CF-0401914	Safety and Inspections Facility	1,000	9,800	0	0	0	0
CF-0501475	Duluth and Case Recreation Center and Hub Library	2,218	8,642	0	0	0	0
CF-0501742	Arlington Recreation / Merrick Community Center	349	1,651	349	0	349	0
CF-0501755	Phalen Park Historic Arch Bridge Restoration (No. L8560)	652	941	652	941	652	941
CF-0501863	Griffin Building Parking Ramp	25	2,375	0	0	0	0
CF-0501864	Griffin Bldg 5th Floor Buildout	120	0	0	0	0	0
CF-0501865	East District Buildout	120	0	0	0	0	0
CF-0601010	Trillium Site Development	1,305	1,178	305	0	305	0
CF-0701783	Scheffer Recreation Center Reconstruction	505	4,000	0	0	0	0
CF-0701786	West Minnehaha Play Area	0	254	87	166	87	166
CF-0800746	Jimmy Lee Recreation Center/Oxford Pool Redevelopment	1,664	1,937	1,664	1,937	3,601	0

All Project List

Shading reflects changes from previous phase in the process (Dollars in thousands) **CIB Committee All Project** Mayor's **Submissions** Recommendations **Proposed** Loa No. **Proposal Title** CF-0801774 Holly Tot Lot CF-0901778 Palace Recreation Center Renovation/Addition CF-0901784 St. Clair Play Area CF-0901827 New West 7th Branch Library 2.000 CF-0901831 Fire Station 1 and 10 and HQ 2.000 8.000 10.000 CF-1001754 St. Paul Police Department Mounted Patrol-City Facility CF-1001757 Como Park Aquatic Facility 1,938 2,282 CF-1001769 Como Woodland Outdoor Classroom CF-1101329 Dickerman Park Redevelopment CF-1101770 Hancock Play Area CF-1101805 Hamline Park Building - Stone-Block Facade Stabilization Pro CF-1201871 Communications Systems & Maint Building CF-1301919 Merriam Park Rec Center Addition 1,562 CF-1501425 Highland Park Picnic Pavilion Renovation 1,668 CF-1501723 Highland Pool and Bath House Renovation, Phase 2 1,137 CF-1501749 Homecroft Recreation Center 2,027 CF-1501828 Highland Park Library Renovation 2,000 CF-1501845 South West Office Garage & Building Updates CF-1701823 City Property Inventory CF-1701824 City Hall Conference Room Media Upgrade CF-1701842 Downtown Skyway Project CF-1701862 Police Annex Buildout CF-1701962 Fitzgerald Park

All Project List

Shading reflects changes from previous phase in the process (Dollars in thousands) **CIB Committee All Project** Mayor's **Submissions** Recommendations **Proposed** Loa No. **Proposal Title** CF-5501050 Phalen Arcade Park CF-5501745 Blooming Saint Paul / Infrastructure Aesthetics CF-5501776 National Great River Park Master Plan CF-5501844 Central District Patrol Station CF-6600692 Bond Sale Costs CF-6600693 CIB Contingency CF-6600833 Outdoor Court Restoration Program CF-6600834 Pks & Rec Grant Prep/Preliminary Design Investigations-Add CF-6600835 Citywide Tree Planting Program CF-6600836 Citywide Long-Term Capital Maintenance Program 1,500 1,500 1,668 1,832 1,668 1,832 17,247 CF-6600839 City Sales Tax 17,247 17,247 17,247 CF-6600869 Transfers to Debt Service Fund CF-6601054 Children's Outdoor Play Area Improvements CF-6601702 Sustainability and Environmental Facility Upgrades CF-6601722 Asphalt Restoration and Replacement Program CF-6601760 Security Cameras for Surveillance CF-6601762 Facility Renovation Program CF-6601767 Park System Grant Match Fund CF-6601787 Citywide Capital Maintenance Program Addition CF-6601822 City Data Network Upgrade CF-6601825 Centralized File and Email Archive CF-6601826 Fiber Network to City Buildings 2,300 2,300 CF-6601843 Canine Parking Lot & Handicap Access

All Project List

J	•	Shading reflect	ts changes from	previous phase in	the process	(Dollars in	thousands)
		All Pro Submiss	•	CIB Con Recommen		Mayor' Propose	I
Log No.	Proposal Title	2008	2009	2008	2009	2008	2009
CF-6601870	Defensive Tactics Facility	25	336	0	0	0	0
RE-0301855	Riverview Commercial Club Site Reconstruction	150	0	275	0	275	0
RE-0301918	Housing Rehab Loans-Health and Safety	250	250	0	0	0	0
RE-0501847	Payne-Phalen Value Gap Fund	200	200	0	0	0	0
RE-0501851	Revolving Interim Construction Housing Financing Fund	200	200	0	0	0	0
RE-0601854	Rice Street Business Investment Fund	150	150	0	0	0	0
RE-0701802	Frogtown Facelift Rehab Loan Program	340	340	200	200	200	200
RE-0701803	Frogtown Flexible Fund for Housing Development	175	175	150	150	150	150
RE-0701853	Rice Street Business Facade Improvement Program	75	0	0	0	0	0
RE-1101761	Snelling Avenue Business Investment Fund	150	150	0	0	0	0
RE-1501775	Ford Site Planning	335	125	0	0	0	0
RE-5501771	East Side Home Improvement Revolving Loan Fund	500	500	400	400	400	400
RE-5501773	Economic Development Fund	200	200	200	200	200	200
RE-5501806	Home Improvement Plus	150	250	150	150	150	150
RE-5501867	Sparc Deferred Loan Program	300	300	250	250	250	250
RE-6600840	Vacant & Hazardous Building Demolition	1,100	1,100	500	500	500	500
RE-6601753	Home Improvement Lending Program	375	375	281	318	281	318
RE-6601807	Invest St. Paul: Home Purchase and Rehab. Fund	1,500	1,500	1,000	1,000	1,000	1,000
RE-6601808	Invest St. Paul: Housing Real Estate Dev. Fund	2,000	2,000	506	506	506	506
RE-6601809	Invest St. Paul: Community Collaboration for Home Ownership	500	500	500	500	500	500
RE-6601810	Invest St. Paul: Commercial Corridor and Citywide Econ. Dev.	500	500	500	500	500	500
RE-6601811	Invest St. Paul: Small Business Assistance Program	300	300	0	300	0	300
RE-6601812	Invest St. Paul: Community Construction Employment Program	200	200	0	0	0	0

All Project List (Dollars in thousands)

buaget	Summary	Shading reflects	s changes from	previous phase in	the process	-	thousands)
Log No. Proposal Title RE-6601846 Neighborhood Revitalization Fund RE-6601866 Solar Hot Water Demonstration Project SU-0101888 Burns Avenue Lighting-Suburban to Ruth SU-0101897 Third Street Lighting White Bear Avenue to McKnight Road SU-0101908 Old Hudson Road Lighting-Birmingham to McKnight SU-0201746 White Bear Avenue (Hazel Park) Bridge Improvements SU-0201903 Maryland Avenue - Phalen Village Left Turn Lanes SU-0301142 South Wabasha "Green" Stairway Reconstruction SU-0301747 West Winifred Street Lights SU-0401885 Earl Street Reconstruction-Mounds to Pacific SU-0401907 Old Hudson Road Lighting-Maria to Earl SU-0401909 Mounds Boulevard Reconstruction - Earl to Burns	All Proj Submiss	Mayor' Propose					
Log No.	Proposal Title	2008	2009	Recommen 2008	2009	2008	2009
RE-6601846	Neighborhood Revitalization Fund	1,000	1,000	500	500	500	500
RE-6601866	Solar Hot Water Demonstration Project	0	100	0	0	0	o
SU-0101888	Burns Avenue Lighting-Suburban to Ruth	0	161	0	0	0	0
SU-0101897	Third Street Lighting White Bear Avenue to McKnight Road	379	0	0	0	0	0
SU-0101908	Old Hudson Road Lighting-Birmingham to McKnight	0	947	0	0	0	0
SU-0201746	White Bear Avenue (Hazel Park) Bridge Improvements	140	0	0	0	0	0
SU-0201903	Maryland Avenue - Phalen Village Left Turn Lanes	40	100	40	100	40	100
SU-0301142	South Wabasha "Green" Stairway Reconstruction	60	0	60	0	60	0
SU-0301747	West Winifred Street Lights	290	0	290	0	290	0
SU-0401885	Earl Street Reconstruction-Mounds to Pacific	1,076	0	0	0	0	0
SU-0401907	Old Hudson Road Lighting-Maria to Earl	0	270	0	0	0	0
SU-0401909	Mounds Boulevard Reconstruction - Earl to Burns	1,172	0	0	0	0	0
SU-0401916	6th Street Improvements - Maria to Sinnen	1,256	0	0	1,005	0	1,005
SU-0401917	East 6th Street Lighting	408	0	0	0	0	0
SU-0401920	Mounds Boulevard Street Lights	188	0	0	0	0	0
SU-0401944	Earl Street Bridge Enhancement	240	0	0	0	0	0
SU-0501758	Payne Avenue Bridge - Lighting & Rails	0	190	0	0	0	0
SU-0501875	Maryland Avenue at Payne Avenue - Intersection Redesign	0	20	0	0	0	0
SU-0501883	Forest Street Reconstruction - Wells to Maryland	0	2,162	0	0	0	0
SU-0501886	Earl Street Reconstruction-York to Maryland	0	1,942	0	0	0	0
SU-0501895	Maryland Avenue at Arkwright Street - Intersection Redesign	0	20	0	0	0	0
SU-0501904	Payne Avenue Streetscape - Phalen to Case	0	950	0	0	0	0
SU-0501905	Payne Avenue Reconstruction and Streetscape	1,300	0	1,300	0	1,300	0

All Project List

Shading reflects changes from previous phase in the process (Dollars in thousands) **CIB Committee All Project** Mayor's **Submissions** Recommendations **Proposed** Loa No. **Proposal Title** SU-0601894 Wheelock Parkway Bridge No. 90396 Replacement SU-0601912 Rice Street Bridge 9470 Replacement 2.860 2.860 2.860 SU-0601913 Rice Street and Maryland Avenue Intersection Redesign SU-0701873 Minnehaha Avenue Widening - Pierce Butler to Dale SU-0701900 Rice Street Lighting-University to Sycamore SU-0701902 Pierce Butler East Extension (Phase I) 2.000 3,000 1.902 3.000 1,902 3,000 SU-0801899 Selby Avenue Reconstruction (Phase III) - Kent to Arundel 1,000 1,000 1,000 SU-0901898 Smith Avenue Reconstruction - W. 7th to Grand SU-1001896 Victoria Street Reconstruction-Maryland to Arlington 1,300 1,300 1,300 SU-1101763 Albert Street Bicycle Route Connection SU-1201849 Raymond Avenue Traffic Calming 1,400 SU-1201890 Bioscience/West Gate Extension Design 1,240 SU-1301813 Marshall Avenue Median & "Green Street" Project SU-1401868 Street Light Upgrade on West Summit Avenue SU-1501752 Mississippi River Boulevard Path at Ford Bridge SU-1501884 Edgcumbe Road Bridge No. L8804 Replacement SU-1700785 Wabasha Bridge Shortfall SU-1701857 Port Security Protection System 2,623 2,623 SU-1701880 Kellogg Boulevard Bridge No. 92797 and 92798 Replacement SU-1701910 Robert Street Stairway Replacement SU-5501476 3rd Street/Kellogg Bridge Streetscape Improvements 1,400 SU-5501756 Forest Street Bridge - Railing and Lights SU-5501852 Rice Street Bridge, Sidewalk, and Lighting Project

All Project List

J	•	Shading reflect	ts changes from	n previous phase ir	the process	(Dollars	in thousands)
		All Pro Submis	- 1	CIB Con Recommen		Mayo Propos	
Log No.	Proposal Title	2008	2009	2008	2009	2008	2009
SU-5501856	ShotSpotter Program	987	128	0	0	0	0
SU-5501869	Warner and Childs Road Bridge Intersection Study	100	0	0	0	0	0
SU-5501874	Midtown Greenway - Saint Paul Extension (Phases I & II)	809	4,447	1,209	4,447	1,209	4,447
SU-5501877	Lexington Bikeway and Bridges	150	450	150	450	150	450
SU-5501881	Kellogg Blvd & John Ireland Blvd - Turn Lanes and Bike Lanes	0	310	0	310	0	310
SU-5501882	Irvine Wall and Streetscape Construction	180	1,320	0	0	0	0
SU-5501892	Ayd Mill Road ROW and Hamline Bridge	2,000	200	0	0	0	0
SU-5501893	Ayd Mill Road Ramp from I-35E	150	0	150	0	150	0
SU-5501942	Snelling Avenue Green Street Planning	45	0	45	0	45	0
SU-6600816	Residential Street Vitality Paving Program	11,492	11,492	11,492	11,492	11,492	11,492
SU-6600817	Local Street, Alley, Sewer & Lighting Improvements	543	543	543	543	543	543
SU-6600818	Municipal State Aid Contingency	300	300	300	300	300	300
SU-6600819	Major Sewer Repair Program	1,961	2,019	1,961	2,019	1,961	2,019
SU-6600820	Sewer System Rehabilitation Program	6,461	6,590	6,461	6,590	6,461	6,590
SU-6600821	Sidewalk Reconstruction Program	790	790	790	790	790	790
SU-6600823	Stormwater Quality Improvements Program	500	500	500	500	500	500
SU-6600824	Signal Enhancements/Traffic Channelization Program	100	100	100	100	100	100
SU-6600825	Signal Installation Program	150	150	150	150	150	150
SU-6600827	Traffic Calming Program	50	50	50	50	50	50
SU-6600828	Pedestrian Traffic Safety Program	50	50	50	50	50	50
SU-6601164	Railroad Crossing Safety Improvements	50	50	50	50	50	50
SU-6601277	Real Estate Division Design Services	30	30	30	30	30	30
SU-6601683	Sewer Tunnel Repair Program	0	0	0	0	0	0

All Project List (Dollars in thousands)

Duagei	Julillary		Shading reflects	changes from	previous phase in	n the process		n thousands)
Log No.	Proposal Title		All Project Submissions		CIB Con Recommer		Mayor Propos	
Log No.	Proposal fille		2008	2009	2008	2009	2008	2009
SU-6601744	Traffic Devices and Signage		273	0	All Market Committee O	0	0	0
SU-6601834	Community Warning System		0	1,375	0	828	0	828
SU-6601876	Lighting Infrastructure Replacement Program		100	100	0	111111111111111111111111111111111111111	0	0
SU-6601878	Citywide Lighting Improvements Program		25	25	25	25	25	25
SU-6601889	City Bridge Enhancement Program		250	250	halliggiiningiini,	0 (1865)	0	0
SU-6601891	Bicycle Facilities Program		30	30	30	30	30	30
SU-6601901	Preliminary Design Program		150	150	0		0	0
SU-6601906	Safe Routes to School Program		225	50	212	50	212	50
SU-6601943	Uninterrupted Power Supply System		50	0	50	0	50	0
SU-6601982	Park and Library Facility Maintenance		0	0	0	0	1,000	0
SU-6601983	Technology Needs		0	0	0	0	0	0
		Total:	89,651	119,824	67,318	68,255	67,632	76,318

Score TF Rank	Log No.	Proposal Title	Priors	2008 Proposed	2009 Tentative	2010 Tentative	2011 Tentative	2012 Tentative	Total (not includin priors)
apital Im	p. Bonds	<u> </u>							
	CF-6600692	Bond Sale Costs	1,060	130	130	130	130	130	650
	CF-6600693	CIB Contingency	1,052	250	250	250	250	250	1,250
	CF-6600833	Outdoor Court Restoration Program	0	251	251	251	251	251	1,255
	CF-6600834	Pks & Rec Grant Prep/Preliminary Design Investigations-Add	0	30	30	30	30	30	150
	CF-6600835	Citywide Tree Planting Program	0	350	350	350	350	350	1,750
	CF-6600836	Citywide Long-Term Capital Maintenance Program	6,819	1,668	1,832	1,500	1,500	1,500	8,000
	CF-6601054	Children's Outdoor Play Area Improvements	899	250	250	250	250	250	1,250
	CF-6601722	Asphalt Restoration and Replacement Program	0	250	250	250	250	250	1,250
	SU-1700785	Wabasha Bridge Shortfall	1,520	300	0	0	0	0	300
	SU-6600816	Residential Street Vitality Paving Program	74,464	0	0	0	0	0	(
	SU-6600821	Sidewalk Reconstruction Program	511	0	0	0	0	0	
	SU-6600824	Signal Enhancements/Traffic Channelization Program	500	100	100	100	100	100	50
	SU-6600825	Signal Installation Program	270	45	45	45	45	45	22
	SU-6600827	Traffic Calming Program	265	50	50	50	50	50	250
	SU-6600828	Pedestrian Traffic Safety Program	300	50	50	50	50	50	250
	SU-6601164	Railroad Crossing Safety Improvements	20	10	10	10	10	10	5
	SU-6601982	Park and Library Facility Maintenance	0	1,000	0	500	500	500	2,50
		Technology Needs	0	0	0	500	500	500	1,500
90.06 1	SU-0301142	South Wabasha "Green" Stairway Reconstruction	0	60	0	200	170	0	43
87.58 2	SU-1501884	Edgcumbe Road Bridge No. L8804 Replacement	100	0	110	0	0	0	110
83.85 3	SU-0601894	Wheelock Parkway Bridge No. 90396 Replacement	180	0	240	0	0	0	24
80.75 1	CF-5501050	Phalen Arcade Park	150	580	0	0	0	0	580
75.16 4	SU-0601912	Rice Street Bridge 9470 Replacement	0	310	0	0	0	0	31
		Bruce Vento Nature Sanctuary Stair Connection	0	0	620	0	0	0	620
74.53 13	SU-1701880	Kellogg Boulevard Bridge No. 92797 and 92798 Replacement	0	40	0	0	300	0	340
		Robert Street Stairway Replacement	15	40	0	0	0	0	4
		Lexington Bikeway and Bridges	0	0	200	250	0	0	450
73.91 5	CF-5501776	National Great River Park Master Plan	0	250	0	0	0	0	25
		Palace Recreation Center Renovation/Addition	0	40	0	0	0	0	40
72.05 17	SU-5501874	Midtown Greenway - Saint Paul Extension (Phases I & II)	0	809	1,213	1,134	1,701	0	4,857

Score	TF Rank	Log No.	Proposal Title	Priors	2008 Proposed	2009 Tentative	2010 Tentative	2011 Tentative	2012 Tentative	Total (not including priors)
Capita	al Im	p. Bonds	<u>i</u>							
71.43	9	CF-0201772	Harriet Island Regional Park TEA 21 Match	0	620	0	0	0	0	620
71.43	11	CF-1001757	Como Park Aquatic Facility	0	0	0	1,938	2,282	0	4,220
70.81	18	SU-6601834	Community Warning System	0	0	828	0	0	0	828
70.19	7	CF-0201768	Hamline Hague Tot Lot/Sitework	0	280	0	0	0	0	280
67.70	14	CF-0501755	Phalen Park Historic Arch Bridge Restoration (No. L8560)	30	652	941	0	0	0	1,593
67.70	17	CF-0601010	Trillium Site Development	150	305	0	1,178	0	0	1,483
67.08	6	SU-1201849	Raymond Avenue Traffic Calming	0	0	225	0	0	0	225
65.84	16	CF-5501844	Central District Patrol Station	0	50	0	0	0	0	50
63.35	23	CF-1501723	Highland Pool and Bath House Renovation, Phase 2	1,190	0	0	790	1,137	0	1,927
62.73	4	CF-0201804	Furness Linear Park Extension and Improvements	204	0	683	0	0	0	683
61.49	8	SU-6601943	Uninterrupted Power Supply System	0	50	0	0	0	0	50
61.49	18	RE-6601811	Invest St. Paul: Small Business Assistance Program	0	0	300	0	0	0	300
60.87	28	SU-6601906	Safe Routes to School Program	0	37	50	50	50	50	237
59.01	30	CF-0800746	Jimmy Lee Recreation Center/Oxford Pool Redevelopment	13,996	0	0	0	0	0	0
58.39	9	SU-6601878	Citywide Lighting Improvements Program	0	25	25	25	25	25	125
57.76	10	SU-1101763	Albert Street Bicycle Route Connection	0	8	0	0	0	0	8
56.52	12	SU-6601891	Bicycle Facilities Program	0	30	30	30	30	30	150
56.52	35	CF-1701962	Fitzgerald Park	0	0	0	100	0	0	100
54.66	36	CF-1001769	Como Woodland Outdoor Classroom	0	40	0	0	0	0	40
			Total Capital Imp. Bonds	103,695	8,960	9,063	9,961	9,961	4,371	42,316
Comn	n De	v. Block	<u>Grnt</u>							
88.20	1	RE-5501806	Home Improvement Plus	150	150	150	0	0	0	300
87.58	2	RE-6601846	Neighborhood Revitalization Fund	500	500	500	0	0	0	1,000
83.85	3	RE-5501773	Economic Development Fund	200	200	200	0	0	0	400
74.53	2	CF-0301743	Baker Play Area	0	352	0	0	0	0	352
73.29	8	RE-5501771	East Side Home Improvement Revolving Loan Fund	400	400	400	0	0	0	800
72.67	8	CF-0801774	Holly Tot Lot	0	0	257	0	0	0	257
72.67	9	RE-6600840	Vacant & Hazardous Building Demolition	1,454	500	500	0	0	0	1,000

71.43 10 CF-0 70.81 4 RE-0 70.81 19 RE-0 70.19 13 RE-0 69.57 12 CF-0 69.57 20 RE-0 65.22 13 CF-1 64.60 15 RE-0 63.35 21 CF-0 62.73 16 RE-0 61.49 7 RE-0 57.76 12 RE-0 SU-0 SU-0 SU-0 74.53 13 SU-7 74.53 15 SU-0 70.81 16 SU-0	RE-0701802 Frogtown Facelift Rehab Loan Program St. Clair Play Area RE-0701803 Frogtown Flexible Fund for Housing Development RE-6601810 Invest St. Paul: Commercial Corridor and Citywide Econ. Dev. RE-6601809 Invest St. Paul: Community Collaboration for Home Ownership St-0701786 West Minnehaha Play Area RE-6601808 Invest St. Paul: Housing Real Estate Dev. Fund	200 0 150 500	200 0 150 500	200 373 150	0	0	0	
71.43 10 CF-0 70.81 4 RE-0 70.81 19 RE-0 70.19 13 RE-0 69.57 12 CF-0 69.57 20 RE-0 65.22 13 CF-1 64.60 15 RE-0 63.35 21 CF-0 62.73 16 RE-0 61.49 7 RE-0 57.76 12 RE-0 SU-0 SU-0 SU-0 74.53 13 SU-7 74.53 15 SU-0 70.81 16 SU-0	RE-0701784 St. Clair Play Area RE-0701803 Frogtown Flexible Fund for Housing Development RE-6601810 Invest St. Paul: Commercial Corridor and Citywide Econ. Dev. RE-6601809 Invest St. Paul: Community Collaboration for Home Ownership RE-0701786 West Minnehaha Play Area	0 150 500	0 150	373		0	0	
70.81 4 RE-0 70.81 19 RE-0 70.19 13 RE-0 69.57 12 CF-0 69.57 20 RE-0 65.22 13 CF-1 64.60 15 RE-0 62.73 16 RE-0 62.73 16 RE-0 57.76 12 RE-0 SU-0 SU-0 SU-0 74.53 13 SU-7 74.53 15 SU-0 70.81 16 SU-0	RE-0701803 Frogtown Flexible Fund for Housing Development RE-6601810 Invest St. Paul: Commercial Corridor and Citywide Econ. Dev. RE-6601809 Invest St. Paul: Community Collaboration for Home Ownership RF-0701786 West Minnehaha Play Area	150 500	150		0			400
70.81 19 RE-6 70.19 13 RE-6 69.57 12 CF-0 69.57 20 RE-6 65.22 13 CF-1 64.60 15 RE-6 63.35 21 CF-0 62.73 16 RE-6 61.49 7 RE-0 57.76 12 RE-6 SU-6 SU-6 74.53 13 SU-7 74.53 15 SU-6 70.81 16 SU-6	RE-6601810 Invest St. Paul: Commercial Corridor and Citywide Econ. Dev. RE-6601809 Invest St. Paul: Community Collaboration for Home Ownership CF-0701786 West Minnehaha Play Area	500		150		0	0	373
70.19 13 RE-6 69.57 12 CF-0 69.57 20 RE-6 65.22 13 CF-1 64.60 15 RE-6 63.35 21 CF-0 62.73 16 RE-6 61.49 7 RE-0 57.76 12 RE-6 Municipal Sta SU-6 SU-6 SU-6 74.53 13 SU-7 74.53 15 SU-6 70.81 16 SU-6	RE-6601809 Invest St. Paul: Community Collaboration for Home Ownership CF-0701786 West Minnehaha Play Area		500	130	0	0	0	300
69.57 12 CF-0 69.57 20 RE-0 65.22 13 CF-1 64.60 15 RE-0 63.35 21 CF-0 62.73 16 RE-0 61.49 7 RE-0 57.76 12 RE-0 Municipal Sta SU-0 SU-0 SU-0 74.53 13 SU-7 74.53 15 SU-0 70.81 16 SU-0	CF-0701786 West Minnehaha Play Area	500	300	500	0	0	0	1,000
69.57 20 RE-6 65.22 13 CF-1 64.60 15 RE-6 63.35 21 CF-0 62.73 16 RE-6 61.49 7 RE-6 57.76 12 RE-6 Municipal Sta SU-6 5U-6 74.53 13 SU-7 74.53 15 SU-6 70.81 16 SU-6			500	500	0	0	0	1,000
65.22 13 CF-1 64.60 15 RE-6 63.35 21 CF-0 62.73 16 RE-6 61.49 7 RE-0 57.76 12 RE-6 Municipal Sta SU-6 SU-6 SU-6 74.53 13 SU-7 74.53 15 SU-6 72.05 17 SU-6 70.81 16 SU-0	RE-6601808 Invest St. Paul: Housing Real Estate Dev. Fund	0	87	166	0	0	0	253
64.60 15 RE-6 63.35 21 CF-0 62.73 16 RE-6 61.49 7 RE-0 57.76 12 RE-6 Municipal Sta SU-6 SU-6 SU-6 74.53 13 SU-7 74.53 15 SU-6 72.05 17 SU-6 70.81 16 SU-0	5	1,150	506	506	0	0	0	1,012
63.35 21 CF-0 62.73 16 RE-6 61.49 7 RE-0 57.76 12 RE-0 Municipal Sta SU-0 SU-0 74.53 13 SU-7 74.53 15 SU-6 72.05 17 SU-6 70.81 16 SU-0	F-1101770 Hancock Play Area	0	0	230	0	0	0	230
62.73 16 RE-5 61.49 7 RE-6 57.76 12 RE-6 Municipal Sta SU-6 SU-6 SU-6 74.53 13 SU-7 74.53 15 SU-5 72.05 17 SU-5 70.81 16 SU-6	RE-6601807 Invest St. Paul: Home Purchase and Rehab. Fund	1,625	1,000	1,000	0	0	0	2,000
61.49 7 RE-0 57.76 12 RE-0 Municipal Sta SU-0 SU-0 SU-0 74.53 13 SU-7 74.53 15 SU-0 72.05 17 SU-0 70.81 16 SU-0	CF-0501742 Arlington Recreation / Merrick Community Center	0	349	0	0	0	0	349
57.76 12 RE-6 Municipal Sta SU-6 SU-6 74.53 13 SU-7 74.53 15 SU-6 72.05 17 SU-6 70.81 16 SU-6	RE-5501867 Sparc Deferred Loan Program	250	250	250	0	0	0	500
Municipal Sta SU-6 SU-6 SU-6 74.53 13 SU-7 74.53 15 SU-6 72.05 17 SU-6 70.81 16 SU-0	RE-0301855 Riverview Commercial Club Site Reconstruction	0	275	0	0	0	0	275
74.53 13 SU-74.53 15 SU-572.05 17 SU-570.81 16 SU-6	RE-6601753 Home Improvement Lending Program	250	281	318	0	0	0	599
74.53 13 SU-74.53 15 SU-572.05 17 SU-570.81 16 SU-6	Total Comm Dev. Block Grnt	7,329	6,200	6,200	0	0	0	12,400
74.53 13 SU-74.53 15 SU-572.05 17 SU-570.81 16 SU-6	State Aid							
74.53 13 SU-1 74.53 15 SU-5 72.05 17 SU-5 70.81 16 SU-0		074	200	200	200	200	200	4 500
74.53 13 SU-74.53 15 SU-572.05 17 SU-570.81 16 SU-6	SU-6600818 Municipal State Aid Contingency	971	300 105	300 105	300	300 105	300	1,500 525
74.53 13 SU-74.53 15 SU-8 72.05 17 SU-8 70.81 16 SU-6	SU-6600825 Signal Installation Program	630	40		105	40	105	200
74.53 15 SU-5 72.05 17 SU-5 70.81 16 SU-0	SU-6601164 Railroad Crossing Safety Improvements SU-1701880 Kellogg Boulevard Bridge No. 92797 and 92798 Replacement	380	40	40 0	40 657	818	40	1,475
72.05 17 SU-5	SU-5501877 Lexington Bikeway and Bridges	0	150	250	250	0	0	650
70.81 16 SU-0	SU-5501874 Midtown Greenway - Saint Paul Extension (Phases I & II)	0	400	230	0	0	0	400
	SU-0601913 Rice Street and Maryland Avenue Intersection Redesign	0	500	100	0	0	0	600
	SU-0801899 Selby Avenue Reconstruction (Phase III) - Kent to Arundel	1,400	915	0	0	0	0	915
	SU-0201993 Maryland Avenue - Phalen Village Left Turn Lanes	20	40	100	500	0	0	640
	SU-0301747 West Winifred Street Lights	0	203	0	0	0	0	203
	70 000 17 47 VYOOL VYIIIII OU OLIOOL LIGHIG	0	1,250	0	0	0	0	1,250
		0	0	1,041	0	0	0	1,041
59.63 29 SU-5	SU-0501905 Payne Avenue Reconstruction and Streetscape SU-1001896 Victoria Street Reconstruction-Maryland to Arlington	0	0	310	0	0	0	310

Score F	TF Rank	Log No.	Proposal Title	Priors	2008 Proposed	2009 Tentative	2010 Tentative	2011 Tentative	2012 Tentative	Total (not including priors)
<u>Munici</u>	ipal	State Aid	<u>d</u>							
58.39	31	SU-0701902	Pierce Butler East Extension (Phase I)	0	1,902	3,000	0	0	0	4,902
57.76	11	SU-5501942	Snelling Avenue Green Street Planning	0	45	0	0	0	0	45
57.14	34	SU-0401916	6th Street Improvements - Maria to Sinnen	0	0	754	0	0	0	754
45.34	55	SU-5501893	Ayd Mill Road Ramp from I-35E	0	150	0	0	0	0	150
			Total Municipal State Aid	3,401	6,000	6,000	1,852	1,263	445	15,560
Street	lmp	orv. Bond	ls .							
			Bond Sale Costs	340	170	170	170	170	170	850
		SU-6600816	Residential Street Vitality Paving Program	21,114	11,492	11,492	11,492	11,492	11,492	57,460
			Local Street, Alley, Sewer & Lighting Improvements	326	163	163	163	163	163	815
			Sidewalk Reconstruction Program	825	675	675	675	675	675	3,375
			Total Street Imprv. Bonds	22,605	12,500	12,500	12,500	12,500	12,500	62,500
Public	Saf	fety Bond	ds							
			Bond Sale Costs	70	0	0	0	0	0	0
62.73	26	CF-0901831	Fire Station 1 and 10 and HQ	0	0	10,000	0	0	0	10,000
			Total Public Safety Bonds	70	0	10,000	0	0	0	10,000
Sales [*]	Тах	Citv								
			City Sales Tax	67,527	15,600	15,600	0	0	0	31,200
			Total Sales Tax City	67,527	15,600	15,600	0	0	0	31,200
S Tax	Int.	Earnings	3							
			City Sales Tax	4,187	670	670	0	0	0	1,340
			Total S Tax Int. Earnings	4,187	670	670	0	0	0	1,340
	_	ın Repayı								

Score TF L Rank	Log No.	Proposal Title	Priors	2008 Proposed	2009 Tentative	2010 Tentative	2011 Tentative	2012 Tentative	Total (not including priors)
S Tax Loan	Repayı	<u>nent</u>							
CF	F-6600839	City Sales Tax	6,667	977	977	0	0	0	1,954
		Total S Tax Loan Repayment	6,667	977	977	0	0	0	1,954
CIB Prior Yr	r Balan	<u>ce</u>							
CF	F-6600869	Transfers to Debt Service Fund	391	0	0	0	0	0	0
		Total CIB Prior Yr Balance	391	0	0	0	0	0	0
Sales Tax C	ity PY								
		City Sales Tax	4,664	0	0	0	0	0	0
		Total Sales Tax City PY	4,664	0	0	0	0	0	0
Long Term	Lease								
		Jimmy Lee Recreation Center/Oxford Pool Redevelopment	0	3,601	0	0	0	0	3,601
		Total Long Term Lease	0	3,601	0	0	0	0	3,601
<u>Assessmen</u>	ıts								
SL	U-6600817	Local Street, Alley, Sewer & Lighting Improvements	2,500	380	380	380	380	380	1,900
SI	U-6600821	Sidewalk Reconstruction Program	1,592	115	115	115	115	115	575
70.19 19 SL	U-0801899	Selby Avenue Reconstruction (Phase III) - Kent to Arundel	0	85	0	0	0	0	85
62.11 5 SL	U-0301747	West Winifred Street Lights	0	87	0	0	0	0	87
61.49 24 SL	U-0501905	Payne Avenue Reconstruction and Streetscape	0	50	0	0	0	0	50
61.49 25 SL	U-1001896	Victoria Street Reconstruction-Maryland to Arlington	0	0	259	0	0	0	259
57.14 34 SL	U-0401916	6th Street Improvements - Maria to Sinnen	0	0	251	0	0	0	251
		Total Assessments	4,092	717	1,005	495	495	495	3,207
CIB Bd Intre	st Earng	<u>ąs</u>							
CF	F-6600869	Transfers to Debt Service Fund	5,125	700	700	700	700	700	3,500

Score I	TF Rank	Log No.	Proposal Title	Priors	2008 Proposed	2009 Tentative	2010 Tentative	2011 Tentative	2012 Tentative	Total (not including priors)
CIB Bo	d In	trst Earng	<u>as</u>							
			Total CIB Bd Intrst Earngs	5,125	700	700	700	700	700	3,500
Fed. B	rid	ge/RR bo	nds							
83.85			Wheelock Parkway Bridge No. 90396 Replacement	0	0	600	0	0	0	600
			Total Fed. Bridge/RR bonds	0	0	600	0	0	0	600
Federa	al D	iscretnry								
90.06	1	SU-0301142	South Wabasha "Green" Stairway Reconstruction	0	0	0	0	1,700	0	1,700
87.58	2		Edgcumbe Road Bridge No. L8804 Replacement	0	0	360	0	0	0	360
74.53	13	SU-1701880	Kellogg Boulevard Bridge No. 92797 and 92798 Replacement	0	0	0	0	3,700	0	3,700
74.53	15	SU-5501877	Lexington Bikeway and Bridges	0	0	0	1,070	0	0	1,070
72.05	17	SU-5501874	Midtown Greenway - Saint Paul Extension (Phases I & II)	0	0	3,234	0	4,536	0	7,770
60.87	28	SU-6601906	Safe Routes to School Program	0	175	0	175	0	0	350
58.39	31	SU-0701902	Pierce Butler East Extension (Phase I)	0	0	0	7,200	0	0	7,200
			Total Federal Discretnry	0	175	3,594	8,445	9,936	0	22,150
MN De	ept (of Trans.								
75.16	4	SU-0601912	Rice Street Bridge 9470 Replacement	0	1,000	0	0	0	0	1,000
			Total MN Dept of Trans.	0	1,000	0	0	0	0	1,000
<u>Other</u>										
67.70	17	CF-0601010	Trillium Site Development	4,633	0	0	0	0	0	0
		Total Other	4,633	0	0	0	0	0	0	
Public	lm	prov. Aid								
		CF-6600834	Pks & Rec Grant Prep/Preliminary Design Investigations-Add	0	30	30	30	30	30	150
			Local Street, Alley, Sewer & Lighting Improvements	520	0	0	0	0	0	0

Score TF Log No. Rank	Proposal Title	Priors	2008 Proposed	2009 Tentative	2010 Tentative	2011 Tentative	2012 Tentative	Total (not including priors)
Public Improv. Ai	<u>d</u>							
SU-660082	1 Sidewalk Reconstruction Program	2,300	0	0	0	0	0	0
SU-660127	7 Real Estate Division Design Services	90	30	30	30	30	30	150
	Total Public Improv. Aid	2,910	60	60	60	60	60	300
ROW Fund 225								
	1 Sidewalk Reconstruction Program	1,275	0	0	0	0	0	0
	Total ROW Fund 225	1,275	0	0	0	0	0	0
Ramsey County								
	2 Rice Street Bridge 9470 Replacement	0	1,550	0	0	0	0	1,550
	Total Ramsey County	0	1,550	0	0	0	0	1,550
Sanitary Sewer Fe	ees							
SU-660081	9 Major Sewer Repair Program	3,751	1,961	2,019	2,080	0	0	6,060
SU-660082	3 Stormwater Quality Improvements Program	1,000	500	500	500	0	0	1,500
	Total Sanitary Sewer Fees	4,751	2,461	2,519	2,580	0	0	7,560
Sewer Revenue B	onds							
	O Sewer System Rehabilitation Program	12,544	6,461	6,590	6,722	0	0	19,773
	Total Sewer Revenue Bonds	12,544	6,461	6,590	6,722	0	0	19,773
State Grants								
87.58 2 SU-150188	4 Edgcumbe Road Bridge No. L8804 Replacement	0	0	90	0	0	0	90
83.85 3 SU-060189	4 Wheelock Parkway Bridge No. 90396 Replacement	0	0	150	0	0	0	150
	Total State Grants	0	0	240	0	0	0	240
Total:		255,866	67,632	76,318	43,315	34,915	18,571	240,751

PROJECT DETAIL SHEETS

Project: Fire Station 1 and 10 and HQ

Location: West 7th and Randolph Ave

Log No.: CF-0901831

Activity No.:

Department: Fire & Safety Services

Contact: Dave Hiveley

District: 09

Description:

This Facility is intended to meet the Fire and Safety Services needs of the West 7th Street Community. This proposal combines and replaces two fire stations, and Fire Headquarters. The building will not only house the firefighting apparatus and their crews, but it will be utilized for firefighter training, community meetings, and will continue the blood pressure and safe haven services offered at all the fire houses. This fire station will house three firefighter companies. The station will be utilized for some rescue training procedures that will require special detailing of the roof at the hose tower and adjacent areas. It is the intent of Fire and Safety Services that the community will have access to the meeting room area and its support facilities. The site included in this project proposal is located at the corner of West 7th Street and Randolph Avenue.

Remaining prior year funds will be used for design costs. Progress to date: Site acquisition completed with the exception of one parcel. Steps are being taken to try to acquire. Next steps: Begin work on project design.

Justification:

Fire Station 10 was constructed in 1885 and is the oldest active Fire Station in the city. There are two fire companies (8 firefighters) housed at this location, although there has been additions to the building and various remodeling projects to accommodate the current staff of male/female firefighters, it is very crowded both in living spaces and on the apparatus floor where the fire apparatus is parked. The plaster walls on the apparatus floor are crumbling and are impossible to maintain. The hot water boiler is over 30 years and very inefficient; window air conditioners are used and are very inefficient. We have painted the exterior of the building two times in the last ten years and is in need again, the exterior brick surfaces are scaling off and the mortar joints have deteriorated to a point where they need to be tuck pointed. It is very difficult to enter and exit the building with the large fire trucks during emergency situations and we are limited to the size of truck that can be purchased to fit in the garage area.

Phase Description	Financing Source	Priors	2008 Proposed	2009 Tentative	2010 Tentative	2011 Tentative	2012 Tentative	Total (not including priors)
Construction/Rehab	Public Safety Bonds	0	0	10,000	0	0	0	10,000
Total Project Cost 0			0	10,000	0	0	0	10,000
	0.0	0.0	40.0	40.0	40.0			

Project: Community Warning System

Location: Citywide

Log No.: SU-6601834

Activity No.:

Department: Fire & Safety Services

Contact: Dave Hiveley

District: Citywide

Description:

The City of Saint Paul's Community Warning Siren System is a computer monitored, radio controlled network of sirens designed to alert the general public that a large scale emergency exists or is threatening the city. The sirens are a local extension of the national warning system and are sometimes referred to as the civil defense sirens because of their development in anticipated use for warning citizens about enemy attacks against the United States during the Cold War. Although owned and operated by local authorities, the sirens continue to be a part of a nationwide system used in times of national emergencies. The siren system is composed of 37 individual sirens located around the city. The sirens are designed for operation in all weather conditions including periods of low temperatures. When activated together, the sirens produce a high decibel warning to virtually 100 percent of outdoor areas of the city.

Justification:

The community warning system was originally installed in Saint Paul in the 1950's. Most of the equipment remaining is over 50 years old. It is aging; it's outdated and replacement parts to repair are no longer available. In the early 1990's portions of the system were updated, i.e., elimination of telephone controls replaced by computer controlled radio links to the sirens. Those improvements, although necessary at the time, have also become outdated with software and hardware no longer available to support. This project involves replacing all 37 sirens and the computer controlled radio link to activate and monitor the entire system.

Phase Description	Financing Source	Priors	2008 Proposed	2009 Tentative	2010 Tentative	2011 Tentative	2012 Tentative	Total (not including priors)
Construction/Rehab	Capital Imp. Bonds	0	0	828	0	0	0	828
	Total Project Cost	0	0	828	0	0	0	828

Project: Bond Sale Costs

Location: N/A

Log No.: CF-6600692

Activity No.: 925-90104

Department: General Government Accounts/Financial Services

Contact: Dede Demko

District: Citywide

Description:

To set aside a portion of the Capital Improvement Bond proceeds to cover the cost of

issuing the bonds.

ı		fif:	ica	41	^r	٠.
JL	15	LIII	La	ш	UI	ı.

Phase Description	Financing Source	Priors	2008 Proposed	2009 Tentative	2010 Tentative	2011 Tentative	2012 Tentative	Total (not including priors)
Contingency	Capital Imp. Bonds	1,060	130	130	130	130	130	650
	Public Safety Bonds	70	0	0	0	0	0	0
	Street Imprv. Bonds	340	170	170	170	170	170	850
	Total Project Cost	1,470	300	300	300	300	300	1,500

Project: CIB Contingency

Location: N/A

Log No.: CF-6600693

Activity No.: 0T112

Department: General Government Accounts/Financial Services

Contact: Dede Demko

District: Citywide

Description:

To set aside a portion of the Capital Improvement Bond proceeds for unforeseen budget needs such as new project cost overruns and matches to grant received.

Justification:

Experience suggests that some contingency funds will be needed throughout the budget year. This allocation - at approximately 1.3% of CIB Bond proceeds - provides an adequate reserve.

Phase Description	Financing Source	Priors	2008 Proposed	2009 Tentative	2010 Tentative	2011 Tentative	2012 Tentative	Total (not including priors)
Contingency	Capital Imp. Bonds	1,052	250	250	250	250	250	1,250
	Total Project Cost	1,052	250	250	250	250	250	1,250

Project: Citywide Long-Term Capital Maintenance Program

Location: Citywide

Log No.: CF-6600836

Activity No.: 9T037

Department: General Government Accounts/Financial Services

Contact: Dede Demko

District: Citywide

Description:

A specified fund for Capital Maintenance work on City-owned facilities. This program funds the preservation of the City's physical assets.

Justification:

The purpose of this program is to provide a fund to be utilized under specified eligibility guidelines for the repair, replacement, renovation, remodeling, and/or retrofitting of the structural parts and/or service system components of an improved site. This program is necessary to protect the City's investment in its public facilities.

Phase Description	Financing Source	Priors	2008 Proposed	2009 Tentative	2010 Tentative	2011 Tentative	2012 Tentative	Total (not including priors)
Construction/Rehab	Capital Imp. Bonds	6,819	1,668	1,832	1,500	1,500	1,500	8,000
	Total Project Cost	6,819	1,668	1,832	1,500	1,500	1,500	8,000

Project: City Sales Tax

Location:

Log No.: CF-6600839

Activity No.: 930-903XX

Department: General Government Accounts/Financial Services

Contact: Bob Geurs

District: Citywide

Description:

The City collects a 1/2% tax on the sale of goods and services in the City of Saint Paul. This tax, approved by the State of Minnesota, is designated for debt service on bonds issued to renovate the Saint Paul RiverCentre, and for capital projects located in the neighborhoods and the downtown cultural corridor. Funding for the non-RiverCentre activities is allocated through the Neighborhood Sales Tax, and Cultural Sales Tax Program.

Justification:

These funds have previously been approved for this purpose by the State of Minnesota and the City Council. This budget reflects anticipated city sales tax collections and disbursements to debt service and the STAR Program.

Phase Description	Financing Source	Priors	2008 Proposed	2009 Tentative	2010 Tentative	2011 Tentative	2012 Tentative	Total (not including priors)
Ann'l Program- Sales Tax Cultural	S Tax Int. Earnings	504	100	100	0	0	0	200
	S Tax Loan Repayment	315	44	44	0	0	0	88
	Sales Tax City	8,423	1,560	1,560	0	0	0	3,120
	Sales Tax City PY	815	0	0	0	0	0	0
Ann'l Program- Sales Tax	S Tax Int. Earnings	3,453	550	550	0	0	0	1,100
Neighborhood	S Tax Loan Repayment	6,352	933	933	0	0	0	1,866
	Sales Tax City	26,763	7,800	7,800	0	0	0	15,600
	Sales Tax City PY	3,810	0	0	0	0	0	0
Ann'l Program- Sales Tax RC Debt	S Tax Int. Earnings	230	20	20	0	0	0	40
	Sales Tax City	32,341	6,240	6,240	0	0	0	12,480
	Sales Tax City PY	39	0	0	0	0	0	0
	Total Project Cost	83,045	17,247	17,247	0	0	0	34,494

2008 PROPOSED SALES TAX REVEN	NUES			
	RiverCentre	Neighborhood STAR	Cultural STAR	Totals
Sales Tax Revenue	\$6,240,000	\$7,800,000	\$1,560,000	\$15,600,000
Loan Repayments		\$933,000	\$44,000	\$977,000
Interest Earnings	\$20,000	\$550,000	\$100,000	\$670,000
Use of Prior Year Revenues	\$0	\$0	\$0	\$0
Totals	\$6,260,000	\$9,283,000	\$1,704,000	\$17,247,000
	RiverCentre	Naighborhood STAD	Cultural CTAD	
		Meighborhood STAK	Cultural STAK	Totals
RiverCentre Debt Service		Neighborhood STAR	Cultural STAR	Totals \$6,260,000
RiverCentre Debt Service Transfer to General Debt Service Budget	\$6,260,000	\$3,500,000	Cultural STAR	\$6,260,000
			Cultural STAR	\$6,260,000 \$3,500,000
Transfer to General Debt Service Budget	\$6,260,000	\$3,500,000	Cultural STAR	\$6,260,000 \$3,500,000 \$2,558,000
Transfer to General Debt Service Budget Neighborhood STAR program	\$6,260,000	\$3,500,000 \$2,558,000	Cultural STAR	\$6,260,000 \$3,500,000 \$2,558,000 \$1,700,000
Transfer to General Debt Service Budget Neighborhood STAR program Economic Development Bonds Debt Serv	\$6,260,000	\$3,500,000 \$2,558,000 \$1,700,000	\$1,604,000	\$6,260,000 \$3,500,000 \$2,558,000 \$1,700,000 \$1,525,000
Transfer to General Debt Service Budget Neighborhood STAR program Economic Development Bonds Debt Servi Public Safety Capital Program	\$6,260,000	\$3,500,000 \$2,558,000 \$1,700,000		Totals \$6,260,000 \$3,500,000 \$2,558,000 \$1,700,000 \$1,525,000 \$1,604,000 \$100,000

Project: Transfers to Debt Service Fund

Location: N/A

Log No.: CF-6600869

Activity No.: 90107

Department: General Government Accounts/Financial Services

Contact: Bob Geurs

District: Citywide

Description:

Transfer of interest earnings from prior years' capital improvement bond accounts and project balances from completed projects to capital improvement bonds debt service account.

Justification:

Excess interest earnings and project balances are available in the capital improvement bond accounts and are eligible to be used for debt service on outstanding bonds, thereby avoiding an increase in the tax levy for debt service.

Phase Description	Financing Source	Priors	2008 Proposed	2009 Tentative	2010 Tentative	2011 Tentative	2012 Tentative	Total (not including priors)
Other	CIB Bd Intrst Earngs	5,125	700	700	700	700	700	3,500
	CIB Prior Yr Balance	391	0	0	0	0	0	0
	Total Project Cost	5,516	700	700	700	700	700	3,500

Project: Technology Needs

Location: Citywide

Log No.: SU-6601983

Activity No.:

Department: Office of Technology & Cable

Contact: Andrea Casselton

District: Citywide

Description:

Enhancements to the City's technology infrastructure.

Justification:

The expectations of how the City serves the public have changed dramatically over the last few years. There is more demand for web related services and information. This demand puts a great deal of strain on the existing infrastructure and in some instances prohibits the City from adequately providing the services and/or meetings the needs of citizens.

Phase Description	Financing Source	Priors	2008 Proposed	2009 Tentative	2010 Tentative	2011 Tentative	2012 Tentative	Total (not including priors)
Other	Capital Imp. Bonds	0	0	0	500	500	500	1,500
	Total Project Cost	0	0	0	500	500	500	1,500

Project: Hamline Hague Tot Lot/Sitework

Location: Southwest corner of Hague and Scheuneman Aves.

Log No.: CF-0201768

Activity No.:

Department: Parks and Recreation

Contact: Jody Martinez

District: 02

Description:

Construction of a new children's play area that will meet current Consumer Product Safety Commission guidelines and ADA requirements for accessibility. Related site improvements such as walkways, benches, landscaping, and signage are also included.

Justification:

The current playground is over 25 years old. Due to years of exposure and use the play area's wood and metal structures have been removed due to deterioration and safety hazards. The existing play area does not meet CPSC guidelines, nor does it comply with ADA standards.

Phase Description	Financing Source	Priors	2008 Proposed	2009 Tentative	2010 Tentative	2011 Tentative	2012 Tentative	Total (not including priors)
Const-Plans/Spec's	Capital Imp. Bonds	0	17	0	0	0	0	17
Construction/Rehab	Capital Imp. Bonds	0	238	0	0	0	0	238
Inspection	Capital Imp. Bonds	0	10	0	0	0	0	10
Design	Capital Imp. Bonds	0	15	0	0	0	0	15
	Total Project Cost	0	280	0	0	0	0	280
Estimated Impact on Operating Budget			0.0	0.0	-1.0	-1.0	-1.0	

Project: Harriet Island Regional Park TEA 21 Match

Location: NA

Log No.: CF-0201772

Activity No.:

Department: Parks and Recreation

Contact: Jody Martinez

District: 02

Description:

This project will complete the Harriet Island Regional Park project as envisioned and approved in the 1998 master plan by leveraging \$1,000,000 TEA 21 federal funds. The project will complete the last 1,100 feet of river edge promenade, including riverbank improvements, trail connections, picnic facilities, signage, and lighting.

Justification:

968,500 people visit Harriet Island and the Lilydale trail annually (count from Metropolitan Council 4-year average 2001-2004). The existing riverfront promenade extends from the Wabasha Bridge to the Padelford Boat area but then abruptly ends due to funding issues. Therefore, visitors walking upstream from that area are eventually confronted by an abandoned roadway, chainlink fencing and a severely eroded riverbank. Design/Engineering and a 20% construction match make up this request.

Phase Description	Financing Source	Priors	2008 Proposed	2009 Tentative	2010 Tentative	2011 Tentative	2012 Tentative	Total (not including priors)
Const-Plans/Spec's	Capital Imp. Bonds	0	168	0	0	0	0	168
Construction/Rehab	Capital Imp. Bonds	0	200	0	0	0	0	200
Inspection	Capital Imp. Bonds	0	105	0	0	0	0	105
Design	Capital Imp. Bonds	0	147	0	0	0	0	147
	Total Project Cost	0	620	0	0	0	0	620
Estimated Impact on Operating Budget			0.0	0.0	13.0	13.0	13.0	

Project: Furness Linear Park Extension and Improvements

Location: Furness Parkway - Hoyt to Maryland

Log No.: CF-0201804

Activity No.:

Department: Parks and Recreation

Contact: Jody Martinez

District: 02

Description:

Improvements to the existing park: ground level lighting along existing trail, extend path north along Furness from Montana to Hoyt, provide and complete public sidewalks to Arlington (two sides) and Sherwood (one side) from west to east. Extension: design costs on Cityowned land to continue linear park; landscaping laying asphalt trail, and reforestation where needed; proper fill to level, aesthetic fencing at private property lines; new signage and benches; ground level lighting along new trail.

Justification:

The project would extend and complete a linear park along this City-owned previously abandoned street car line. The extension would provide a bicycle trail link from Larpenteur to Case and at a later date could be incorporated into plans to link the linear park through trails to the Beaver Lake County Park. Improvements, including lighting, new public sidewalks and the new norhern path (towards Hayden Heights Recreation Center) would make the parkway safer. It would also create a sidewalk link between Hayden Heights Recreation Center and Hazel Park Middle School.

Phase Description	Financing Source	Priors	2008 Proposed	2009 Tentative	2010 Tentative	2011 Tentative	2012 Tentative	Total (not including priors)
Const-Plans/Spec's	Capital Imp. Bonds	66	0	52	0	0	0	52
Construction/Rehab	Capital Imp. Bonds	79	0	615	0	0	0	615
Inspection	Capital Imp. Bonds	3	0	16	0	0	0	16
Design	Capital Imp. Bonds	56	0	0	0	0	0	0
	Total Project Cost	204	0	683	0	0	0	683
Estimated Impact on Operating Budget			0.0	0.0	10.0	10.0	10.0	

Project: Baker Play Area

Location: 209 West Page Street

Log No.: CF-0301743

Activity No.:

Department: Parks and Recreation

Contact: Jody Martinez

District: 03

Description:

Demolish and re-construct the existing children's play area. Upgrade the play equipment and surfacing to meet current safety and accessibility standards. Repair site erosion problems.

Justification:

The project is ranked number two for replacement on the 2007 Parks and Recreation Tot Lot Assessment Survey. The existing play area is outdated, potentially unsafe, and inaccessible. The facility is located on the side slope of a steep hill which is eroding from intense foot traffic. The play area needs to be updated to meet the current ADA and CPSC guidelines and new environmental standards.

Phase Description	Financing Source	Priors	2008 Proposed	2009 Tentative	2010 Tentative	2011 Tentative	2012 Tentative	Total (not including priors)
Const-Plans/Spec's	Comm Dev. Block Grnt	0	22	0	0	0	0	22
Construction/Rehab	Comm Dev. Block Grnt	0	300	0	0	0	0	300
Inspection	Comm Dev. Block Grnt	0	11	0	0	0	0	11
Design	Comm Dev. Block Grnt	0	19	0	0	0	0	19
Total Project Cost			352	0	0	0	0	352
	Estimated Impact on Operating Budger				-1.0	-1.0	-1.0	

Project: Bruce Vento Nature Sanctuary Stair Connection

Location: Indian Mounds Park Overlook to Bruce Vento Nature Sanctuary

Log No.: CF-0401785

Activity No.:

Department: Parks and Recreation

Contact: Jody Martinez

District: 04

Description:

This project requires matching funds to an approved TEA-21 Federal grant to provide a pedestrian connection between Indian Mounds Regional Park and Bruce Vento Nature Sanctuary located over 100 feet directly below the bluff. Beginning at the Mounds Park overlook which is just south of Commercial Street along Mounds Boulevard, the connection will be constructed with some combination of trail and stairway to allow linkage of these two park sites and provide access to the adjacent neighborhood.

Justification:

Indian Mounds Regional Park is separated from the new Bruce Vento Nature Sanctuary by steep bluffs. Currently there are no pedestrian connections between these important parks for almost two miles of steep bluff land, between Commercial Street on the west and just short of HWY 61 on the east. Historically, Saint Paul had dozens of stairways traversing the river valley bluffs, connecting individual homes, businesses and entire neighborhoods to one another. As the streetcar system and roadways connected people quickly to their destinations by circumnavigating the bluffs, the old stairways were abandoned. Saint Paul's riverfront renaissance promotes a cleaner, greener Mississippi River valley, growing downtown and bluff-top neighborhoods and healthier lifestyles, and now looks to stairways to again connect people, neighborhoods, downtown and the river valley for commuting and recreation.

Phase Description	Financing Source	Priors	2008 Proposed	2009 Tentative	2010 Tentative	2011 Tentative	2012 Tentative	Total (not including priors)
Const-Plans/Spec's	Capital Imp. Bonds	0	0	168	0	0	0	168
Construction/Rehab	Capital Imp. Bonds	0	0	200	0	0	0	200
Inspection	Capital Imp. Bonds	0	0	105	0	0	0	105
Design	Capital Imp. Bonds	0	0	147	0	0	0	147
	Total Project Cost	0	0	620	0	0	0	620
Estimated Impact on Operating Budget			0.0	0.0	7.0	7.0	7.0	

Project: Arlington Recreation / Merrick Community Center

Location: 665 E. Rose Avenue, St. Paul, MN 55106

Log No.: CF-0501742

Activity No.:

Department: Parks and Recreation

Contact: Jody Martinez

District:

Description:

To combine and expand the services provided by the existing Merrick Community Center located at 715 Edgerton and the Arlington Recreation Center located at 665 E. Rose, into one joint use facility to serve the broad spectrum of community, social, and recreational needs of this East Side St. Paul neighborhood. The facility will be located on land owned by the City of St. Paul at the Arlington Recreation site currently bounded by Maryland, Payne, Rose, and Greenbrier Streets. It will involve the acquisition of four residential properties and the vacating of Rose Street so that the Sue's Park land can be added to the site for additional recreational space. Merrick Community Services (MCS) will collaborate with St. Paul and other partners by raising \$8 million dollars from foundations, businesses, and individuals. The \$349,000 will begin the planning process of a combined Library/Recreation Center Facility. There are plans to request CPIP funds for 2010 financing.

Justification:

Existing facilities on both current sites are in great need of renewal. The 6,000 sq. ft. Arlington Recreation Center was built in 1972 and no longer meets the recreational needs of the community. The 10,000 square foot Merrick Community Center, built in 1960, is crowded with programs such as preschool, youth, employment, case management, a huge Meals on Wheels program, and several other services including the Police Athletic League, English as Second Language classes, and GED classes. There are also many facility repairs that would be very costly. Joining forces with the Park and Recreation Department will provide essential services, prevent duplication, and save operating expenses. This facility will serve a great neighborhood need, is within the "Invest St. Paul" boundaries, meets all of St. Paul's Strategic Plan objectives, and will infuse a sense of renewal and economic vitality which is greatly needed in the Payne Maryland Partnership area.

Phase Description	Financing Source	Priors	2008 Proposed	2009 Tentative	2010 Tentative	2011 Tentative	2012 Tentative	Total (not including priors)
Preliminary Design	Comm Dev. Block Grnt	0	11	0	0	0	0	11
Const-Plans/Spec's	Comm Dev. Block Grnt	0	338	0	0	0	0	338
	Total Project Cost	0	349	0	0	0	0	349

Project: Phalen Park Historic Arch Bridge Restoration (No. L8560)

Location: Phalen Regional Park

Log No.: CF-0501755

Activity No.:

Department: Parks and Recreation

Contact: Jody Martinez

District: 05

Description:

Rehabilitate and restore historic stone-arch brige (L8560) over lagoon waterway located in Phalen Regional Park and which links Lake Phalen, Round Lake, and others via the originally designed waterways constructed between the two lakes. Proved lighting and historic markers.

Justification:

The bridge deck connects the trails that lead to the picnic grounds, walking and biking trails and other park attractions. The deterioration of the bridge, causing danger by falling debris, has closed the passage to boat traffic, by erecting a safety fence. "Jersey barriers" have been erected on the bridge deck closing it to park service and public safety vehicles. Bridge restoration would permit recreational boaters to once again navigate the chain of lakes and allow necessary vehicles to cross. In 2005, the CIB process funded an analysis of bridge repair feasibility and costs. That report is expected in time for this years CIB process to consider.

Phase Description	Financing Source	Priors	2008 Proposed	2009 Tentative	2010 Tentative	2011 Tentative	2012 Tentative	Total (not including priors)
Preliminary Design	Capital Imp. Bonds	30	0	0	0	0	0	0
Const-Plans/Spec's	Capital Imp. Bonds	0	97	0	0	0	0	97
Construction/Rehab	Capital Imp. Bonds	0	450	900	0	0	0	1,350
Inspection	Capital Imp. Bonds	0	20	41	0	0	0	61
Design	Capital Imp. Bonds	0	85	0	0	0	0	85
	Total Project Cost	30	652	941	0	0	0	1,593

Project: Trillium Site Development

Location: Maryland Avenue on the north; Cayuga Street on the south; CP rail track

on the west; and BNSF tracks on the east

Log No.: CF-0601010

Activity No.:

Department: Parks and Recreation

Contact: Jody Martinez

District: 06

Description:

This 44 acre former railroad property was acquired in 2000 by the City of Saint Paul for reclamation, restoration and development as a nature interpretive area and educational site for environmental study. Development of the site will include removal of contaminated soils, soil remediation to allow revegetation of this degraded site, daylighting of the former Trout Brook, creation of new wetlands/raingardens to capture all neighborhood storm runoff, new regional bicycle trail through the site, walking trails, parking area, restroom facility, and interpretive signage.

Justification:

The 2001 Troutbrook Greenway Plan adopted by the City Council in 2001, identified the Trillium Site as a key link in the connection of the State Gateway Trail system to Saint Paul and the existing Mississippi River Trail system. In addition, development of this site presents Saint Paul with a rare opportunity to restore significant habitat and wetlands within a highly fragmented urban landscape. Restoration of the stream and wetlands will serve as the centerpiece for environmental education opportunities proposed for Trillium.

Phase Description	Financing Source	Priors	2008 Proposed	2009 Tentative	2010 Tentative	2011 Tentative	2012 Tentative	Total (not including priors)
Preliminary Design	Capital Imp. Bonds	150	0	0	0	0	0	0
Const-Plans/Spec's	Capital Imp. Bonds	0	163	0	0	0	0	163
Acq/Demolition/Reloc	Other	4,633	0	0	0	0	0	0
Construction/Rehab	Capital Imp. Bonds	0	0	0	1,178	0	0	1,178
Design	Capital Imp. Bonds	0	142	0	0	0	0	142
Total Project Cost 4,783			305	0	1,178	0	0	1,483
Estimated Impact on Operating Budget			0.0	0.0	18.0	18.0	18.0	

Project: West Minnehaha Play Area

Location: 685 Minnehaha Ave. West

Log No.: CF-0701786

Activity No.:

Department: Parks and Recreation

Contact: Jody Martinez

District: 07

Description:

This project will remove old play equipment and replace it with new equipment. Improvements will be made to increase safety and accessibility and, if possible, to expand the play opportunities for multiple age groups. Because of its proximity to a busy street, (Minnehaha Ave) fencing or ornamental railing will be installed.

Justification:

This district has very high numbers of pre-school and school aged children. This, combined with a high percentage of families with income below the poverty level, leads to heavy use of public facilities within the district, at the West Minnehaha Recreation Center and the children's play area in particular. The play area at the West Minnehaha Recreation Center was installed over 25 years ago. Both the recreation center and the play area are very heavily used. Attendance records for 2006 indicate that 83,311 people utilized this center which places it number 13 out of 41 centers. The 2007 Parks and Recreation Tot Lot Assessment Survey, dated January 8th, 2007, ranks the play area 9th for needing replacement out of 78 play areas in the system. The equipment is in serious need of replacement.

Phase Description	Financing Source	Priors	2008 Proposed	2009 Tentative	2010 Tentative	2011 Tentative	2012 Tentative	Total (not including priors)
Const-Plans/Spec's	Comm Dev. Block Grnt	0	5	10	0	0	0	15
Construction/Rehab	Comm Dev. Block Grnt	0	74	140	0	0	0	214
Inspection	Comm Dev. Block Grnt	0	4	5	0	0	0	9
Design	Comm Dev. Block Grnt	0	4	11	0	0	0	15
Total Project Cost			87	166	0	0	0	253
	Estimated Impact on Operating Budget			0.0	-1.0	-1.0	-1.0	

Project: Jimmy Lee Recreation Center/Oxford Pool Redevelopment

Location: 1063 and 1079 Iglehart / Lexington, Marshall, Oxford, Iglehart

Log No.: CF-0800746

Activity No.: 3H038

Department: Parks and Recreation

Contact: Jody Martinez

District: 08

Description:

Remodeling and construction of addition to the Jimmy Lee Recreation Center and Oxford Swimming Pool facilities. The project will integrate the facility needs of Jimmy Lee Recreation Center, Oxford Swimming Pool and the Summit University Teen Center. St. Paul Public Schools will be able to program additional gymnasium space. Required acquisition and project design were completed summer 2006. Construction began October 2006 and is on-going.

Justification:

In 1998, the City began a project to expand the land and facilities at the Jimmy Lee site by acquisition of 27 parcels of land on the two blocks bounded by Lexington Parkway, Concordia Avenue, Oxford Street, and Marshall Avenue. The existing Jimmy Lee facility houses two programs: Jimmy Lee Recreation Center and Summit University Teen Center. The Oxford Pool is adjoined and connected. The facilities are aging and overcrowded and are in need of renovation and expansion to meet community needs. The adjacency of facilities offers a unique opportunity to create a multi-use facility.

Phase Description	Financing Source	Priors	2008 Proposed	2009 Tentative	2010 Tentative	2011 Tentative	2012 Tentative	Total (not including priors)
Const-Plans/Spec's	Capital Imp. Bonds	871	0	0	0	0	0	0
Acq/Demolition/Reloc	Capital Imp. Bonds	4,937	0	0	0	0	0	0
Construction/Rehab	Capital Imp. Bonds	8,118	0	0	0	0	0	0
	Long Term Lease	0	1,614	0	0	0	0	1,614
Equipment/Furnishing	Long Term Lease	0	1,877	0	0	0	0	1,877
Inspection	Long Term Lease	0	110	0	0	0	0	110
Design	Capital Imp. Bonds	70	0	0	0	0	0	0
Total Project Cost 13,996			3,601	0	0	0	0	3,601
Estimated Impact on Operating Budget			0.0	0.0	64.0	64.0	64.0	

Project: Holly Tot Lot

Location: 529 Holly Avenue

Log No.: CF-0801774

Activity No.:

Department: Parks and Recreation

Contact: Jody Martinez

District: 08

Description:

Proposal includes replacing play equipment, adding rubber surfacing, new concrete walks, concrete curbing and stone retaining wall at Holly Tot Lot.

Justification:

Holly Tot Lot was designed in 1981. It is ranked as number 6 for replacement based on the 2007 Parks and Recreation Tot Lot Assessment Survey. The existing play structure has a total of 53 violations with fall/use zone, head entrapment, entanglement and platform violations. As the number of children in the neighborhood continue to increase, (8% increase of children ages 5 to 17), safe play areas are an important community asset to allow children to be active.

Phase Description	Financing Source	Priors	2008 Proposed	2009 Tentative	2010 Tentative	2011 Tentative	2012 Tentative	Total (not including priors)
Const-Plans/Spec's	Comm Dev. Block Grnt	0	0	16	0	0	0	16
Construction/Rehab	Comm Dev. Block Grnt	0	0	218	0	0	0	218
Inspection	Comm Dev. Block Grnt	0	0	9	0	0	0	9
Design	Comm Dev. Block Grnt	0	0	14	0	0	0	14
Total Project Cost 0			0	257	0	0	0	257
	0.0	0.0	-1.0	-1.0	-1.0			

Project: Palace Recreation Center Renovation/Addition

Location: 781 Palace Avenue, St. Paul, MN 55102

Log No.: CF-0901778

Activity No.:

Department: Parks and Recreation

Contact: Jody Martinez

District: 09

Description:

Funding is requested for preliminary planning and design to assess project scope, requirements, and cost estimate for this well attended community gathering spot in the heart of St. Paul's West 7th/ Fort Road District.

Justification:

This 8,316 square foot recreation center was built in 1974 and though some capital maintenance funding has already been spent for critical repairs, the entire building is in need of major updating to meet the current needs of the community, Americans with Disability Act (ADA) and sustainable building guidelines. Updated restroom facilities, water availability from the 1st floor, electrical service and new flooring are a priority. It is one of the most highly attended recreation centers in the city and the only full time center for this neighborhood.

Phase Description	Financing Source	Priors	2008 Proposed	2009 Tentative	2010 Tentative	2011 Tentative	2012 Tentative	Total (not including priors)
Preliminary Design	Capital Imp. Bonds	0	40	0	0	0	0	40
	Total Project Cost	0	40	0	0	0	0	40

Project: St. Clair Play Area

Location: 265 Oneida Street, St. Paul, MN 55102

Log No.: CF-0901784

Activity No.:

Department: Parks and Recreation

Contact: Jody Martinez

District: 09

Description:

This proposal seeks to replace and reconfigure existing play areas with new equipment and synthetic resilient surfacing. Existing concrete walks in front of the building are to be replaced.

Justification:

St. Clair play area is ranked in the top 5 for tot lot replacement based on the 2007 Parks and Recreation Tot Lot Assessment Survey. The play area was constructed in 1983 and does not meet Consumer Product Safety Commission guidelines. The existing equipment is not ADA compliant and 13% of all children and youth between the ages of 5 to 20 have a disability in the area. In addition, the sidewalk in front of the building is a potential safety hazard with uplifted panels and poor drainage.

Phase Description	Financing Source	Priors	2008 Proposed	2009 Tentative	2010 Tentative	2011 Tentative	2012 Tentative	Total (not including priors)
Const-Plans/Spec's	Comm Dev. Block Grnt	0	0	23	0	0	0	23
Construction/Rehab	Comm Dev. Block Grnt	0	0	316	0	0	0	316
Inspection	Comm Dev. Block Grnt	0	0	14	0	0	0	14
Design	Comm Dev. Block Grnt	0	0	20	0	0	0	20
Total Project Cost 0			0	373	0	0	0	373
Estimated Impact on Operating Budget			0.0	0.0	-1.0	-1.0	-1.0	

Project: Como Park Aquatic Facility

Location: Lexington Pkwy. N. and Horton Ave.

Log No.: CF-1001757

Activity No.:

Department: Parks and Recreation

Contact: Jody Martinez

District:

Description:

Design and phased construction of an expanded outdoor aquatics facility at the site of the existing Como Pool. Facility would include: Renovation of the existing pool, New building with outdoor shower facilities, Expanded parking area, Wave pool, Splash Pad, Infrastructure for future development phases.

Justification:

In 2005 a feasibility study, completed by consultants to the Parks Department, confirmed that the existing aquatics facilities in St. Paul are outdated, in need of repair and do not reflect current trends in aquatic design and components. The study included a community survey that showed strong support for expansion of the City's aquatics facilities. There is strong evidence that expanded aquatics opportunities will be very heavily used and could be financially self sustaining with reasonable user fees. The existing facilities at Como serve a very narrow segment of pool users, primarily lap swimmers and small children at the zero depth pool. The Como pool site, because of its size and location, could most easily accommodate an aquatic park. An expanded aquatics facility will provide St. Paul residents with family friendly aquatics recreation that will also generate interest in rental for birthday parties and group sales that can be used to offset operating costs.

Phase Description	Financing Source	Priors	2008 Proposed	2009 Tentative	2010 Tentative	2011 Tentative	2012 Tentative	Total (not including priors)
Const-Plans/Spec's	Capital Imp. Bonds	0	0	0	216	0	0	216
Construction/Rehab	Capital Imp. Bonds	0	0	0	1,136	2,271	0	3,407
Inspection	Capital Imp. Bonds	0	0	0	0	11	0	11
Design	Capital Imp. Bonds	0	0	0	586	0	0	586
Total Project Cost		0	0	0	1,938	2,282	0	4,220

Project: Como Woodland Outdoor Classroom

Location: Como Regional Park

Log No.: CF-1001769

Activity No.:

Department: Parks and Recreation

Contact: Jody Martinez

District:

Description:

Funding is being requested to restore the Historic Dutch Ovens (Joyce Kilmer Fireplace) of Como Regional Park. This WPA feature was originally built with funds donated by the American Legion in 1936. As a result of years of abuse, this structure is crumbling and is currently fenced off from the public. Funding this project will allow the City to restore the Ovens and surrounding structures; the City would install protective firebox grates and a 150ft. boulder barrier along Como Avenue to protect the structure from future damage. We also request funds to have a comprehensive site plan written for the overall project. Main elements of the overall project include: 14.5 acre restored to native plant communities; 2930 ft. of trailes to guide visitors; 50 educational posts placed along the trail (which will correspond with web-accessible guides, written by teacher and students; registration for groups will be done online.)

Justification:

Once restored, the Dutch Ovens will become the meeting location and outdoor classroom area for the Como Outdoor Classroom. The District 10 Board voted on March 21, 2006 to include the Outdoor Classroom in the District 10's Land Use Plan. In addition, the Saint Paul Parks and Recreation Commission approved the Como Woodland Outdoor Classroom concept on December 13, 2006; at which time, the 14.5 acre woodland surrounding the Dutch Ovens was protected for this use. The site plan will guide this community project. The Restoration of the Dutch Ovens will provide the physical structure for students in the historical context of the site as they learn about the environment. The Como OCAC will manage a website for the site which will include online lesson plans developed by teacher and student users so every student's visit can be educational and unique.

Phase Description	Financing Source	Priors	2008 Proposed	2009 Tentative	2010 Tentative	2011 Tentative	2012 Tentative	Total (not including priors)
Preliminary Design	Capital Imp. Bonds	0	2	0	0	0	0	2
Const-Plans/Spec's	Capital Imp. Bonds	0	2	0	0	0	0	2
Construction/Rehab	Capital Imp. Bonds	0	33	0	0	0	0	33
Inspection	Capital Imp. Bonds	0	1	0	0	0	0	1
Design	Capital Imp. Bonds	0	2	0	0	0	0	2
	Total Project Cost	0	40	0	0	0	0	40
	0.0	0.0	13.0	13.0	13.0			

Project: Hancock Play Area

Location: 1610 Hubbard Avenue

Log No.: CF-1101770

Activity No.:

Department: Parks and Recreation

Contact: Jody Martinez

District:

Description:

Remove and replace existing playground equipment, Additional site improvements would be included to improve accessibility, safety, and security through additional landscaping, fencing and site furnishing for the comfort of the play area visitors.

Justification:

This district has over 2,400 children (U.S. Census 2000) with a majority of them school aged. This places a high demand on the available play areas in the district. The existing playground equipment at this site is over 18 yrs. old and many of the components do not meet the current Consumer Product Safety Commission (CPSC) recommendations. In addition, it does not meet current accessibility recommendations of the American Society for Testing Materials (ASTM). The overall design of the play area would benefit from renovation of the equipment, improvements to accessibility and other improvements to circulation, visibility and appearance. This play area is ranked 5th for replacement on the 2007 Parks and Recreation Tot Lot Assessment Survey.

Phase Description	Financing Source	Priors	2008 Proposed	2009 Tentative	2010 Tentative	2011 Tentative	2012 Tentative	Total (not including priors)
Const-Plans/Spec's	Comm Dev. Block Grnt	0	0	14	0	0	0	14
Construction/Rehab	Comm Dev. Block Grnt	0	0	195	0	0	0	195
Inspection	Comm Dev. Block Grnt	0	0	9	0	0	0	9
Design	Comm Dev. Block Grnt	0	0	12	0	0	0	12
	Total Project Cost	0	0	230	0	0	0	230
	Estimated Impact on Operating Budge				-1.0	-1.0	-1.0	

Project: Highland Pool and Bath House Renovation, Phase 2

Location: 1840 Edgcumbe Road

Log No.: CF-1501723

Activity No.:

Department: Parks and Recreation

Contact: Jody Martinez

District:

Description:

Demolish the SW wing of the pool building complex. Renovate and retrofit the N wing of the complex to house the showers, bath rooms and changing facilities required to serve pool users. Upgrade electrical and plumbing systems to meet current code requirements. Upgrade pool and remaining building facilities to meet current accessibility requirements. Construct a new ticket/concession office. Provide additional water play features that would compliment the recently added splash pad and splash pool (Phase I) and serve the 5 year and older age group. Demolish the existing deteriorated parking lot and restore to green space. Build a new expanded parking lot that is accessible to the pool facility entry. Reconfigure site vehicular entry and add storm water management features to handle runoff.

Justification:

Phase I construction will be completed in May, 2007 (facility will be open to the public in June). Phase II would complete the project and fulfill the objectives of the Highland Pool Master Plan.

The pool facility is over 30 years old. Many of its major components are deteriorating, and the 1970's era pool design is no longer regionally competitive as a family swimming facility. The Saint Paul 2005 Aquatics Facilities report identified the Highland Park primary service area as growing over the next five years (p. 4). Families with children, prime pool users, are the demographic group projected to experience the highest percentage of growth.

Physical conditions that justify the improvements are:

- 1. SW wing of the building has deteriorated beyond repair.
- 2. Square footage of the existing building vastly exceeds the functional spatial requirement of the aquatics program (70% wasted space).
- 3. N wing of the building is salvageable and capable of being retrofitted to house the bathrooms, showers and changing facilities.
- 4. Existing plumbing and electrical systems do not meet code.
- 5. The parking lot is deteriorating, is inconveniently located, and does not have adequate capacity to serve the renovated pool facility.
- 6. The main pool, building and parking lot are not handicapped accessible.
- 7. The facility is lacking in play features for older children.

Phase Description	Financing Source	Priors	2008 Proposed	2009 Tentative	2010 Tentative	2011 Tentative	2012 Tentative	Total (not including priors)
Const-Plans/Spec's	Capital Imp. Bonds	158	0	0	118	0	0	118
Construction/Rehab	Capital Imp. Bonds	994	0	0	544	1,087	0	1,631
Inspection	Capital Imp. Bonds	32	0	0	25	50	0	75
Design	Capital Imp. Bonds	6	0	0	103	0	0	103
	Total Project Cost	1,190	0	0	790	1,137	0	1,927
Estimated Impact on Operating Budget			0.0	0.0	-1.0	-1.0	-1.0	

Project: Fitzgerald Park

Location: Block bounded by Minnesota, 9th, 10th and Robert Streets

Log No.: CF-1701962

Activity No.:

Department: Parks and Recreation

Contact: Jody Martinez

District:

17

Description:

The CapitolRiver District Council anticipates the creation of a new 1 block-square park on the north end of downtown to serve as a hub for community life in the new Fitzgerald Park neighborhood and to serve as an active recreation space for residents and workers in the heart of St. Paul. The Park, as specified in the City-adopted Fitzgerald Park Precinct Plan, is to be located on the block bounded by 9th, 10th, Minnesota and Robert Streets.

Currently, the community looks to develop a specific site design for the park. We seek funding in the amount of \$100,000 to allow the Parks Department to engage the district council and community at large in drafting a formal park design that is in keeping with the Fitzgerald Park Precinct Plan and the concerns of local stakeholders.

Justification:

The Fitzgerald Park neighborhood has grown notably in size through residential construction and conversion, starting from 2,467 residents in 2000 to becoming one of the fastest growing residential areas of the city today. Yet the neighborhood has no city park facilities. The majority of residents do not have a car, making the quality of local amenities particularly important.

We know that places like Mears Park in Lowertown have provided a focus for building the community life that attracts people to urban neighborhoods. Neighbors casually meet while enjoying the park or volunteering to perform upkeep. Additionally, there is much local and national evidence that parks also act as an economic development engine to better support further residential and business growth in the neighborhoods surrounding the park.

Looking across the City core, District 17 has roughly 8,500 residents (and 45,000 workers) within the district. Yet unlike similarly-sized neighborhoods, there are no city facilities designed for adult active recreation uses in district 17. And because downtown residents don't have private yards, additional park space has become a key community priority.

Phase Description	Financing Source	Priors	2008 Proposed	2009 Tentative	2010 Tentative	2011 Tentative	2012 Tentative	Total (not including priors)
Preliminary Design	Capital Imp. Bonds	0	0	0	100	0	0	100
	Total Project Cost	0	0	0	100	0	0	100

Project: Phalen Arcade Park

Location: NW quadrant of Karl Neid Lane and Phalen Blvd.

Log No.: CF-5501050

Activity No.:

Department: Parks and Recreation

Contact: Jody Martinez

District:

04 05

Description:

Provide required matching funds to leverage \$1M TEA-21 Federal funds to develop the 3.8 acre site as a trailhead destination for the Bruce Vento Regional Trail based on the approved preliminary design. Project consists of final design and construction and includes the following: restroom facility, unprogrammed open green space, irrigation, parking lot, rain garden, gathering area for trail users, bike racks, lighting, drinking fountain, benches, picnic tables, large group picnic shelter, entry sign, information kiosk, path connections to the Bruce Vento Regional Trail, garden spaces, and an internal loop walking trail.

Justification:

Construction of the new Phalen Blvd. has provided this rare opportunity to create a new city park in an area of the east side of Saint Paul that has limited access to recreational facilities. The park will also provide trail access to the Bruce Vento Regional Trail and the Phalen Blvd. Trail which connects directly to the Gateway Trail to the west. This project will finalize the efforts that have already taken place for the use of this property as part of the award winning Phalen Corridor Design project. The project has been awarded Federal TEA-21 funding for design and construction and requires the local funding match to move forward.

Phase Description	Financing Source	Priors	2008 Proposed	2009 Tentative	2010 Tentative	2011 Tentative	2012 Tentative	Total (not including priors)
Preliminary Design	Capital Imp. Bonds	150	0	0	0	0	0	0
Const-Plans/Spec's	Capital Imp. Bonds	0	380	0	0	0	0	380
Construction/Rehab	Capital Imp. Bonds	0	200	0	0	0	0	200
	Total Project Cost	150	580	0	0	0	0	580
Estimated Impact on Operating Budget			0.0	0.0	18.0	18.0	18.0	

Project: National Great River Park Master Plan

Location: Both sides of the 17 mile Mississippi River Corridor within Saint Paul

Log No.: CF-5501776

Activity No.:

Department: Parks and Recreation

Contact: Jody Martinez

District:

01 03

04

09

13

14

15

Description:

This proposal is for development of a National Great River Park Master Plan for the seventeen mile section of the Mississippi River valley within the Saint Paul city limits. The Master Plan includes: Analysis of existing NGRP resources and individual park plans; Community demographics and needs assessment; Market research survey of Saint Paul residents; Emerging recreational trends assessment; Land acquisition plan; Trail and outdoor recreation amenities plan; Programming and special events marketing plan; Park development funding plan; Operation and management plan; Vehicular and transit plan; Pedestrian and bicycle trail plan; Parking and access plan; River access and usage plan; Neighborhood connections plan; Identification, wayfinding and interpretive signage plan; Riverfront landscape / habitat restoration and environmental stewardship plan; and an Organizational model, financing strategy and marketing plan.

Justification:

Over the past few decades, as industrial uses in the river valley have receded, St. Paul has committed to reconnect itself to the river by relocating roadways away from the river edge, improving water quality through sewer separation, acquiring and renovating park and open space areas and improving public access and connections to the river. The river valley now includes vibrant neighborhoods, active commercial sites, vital transportation corridors and treasured public parklands. These assets have typically been viewed as separate entities without a comprehensive vision of system wide interconnections. This Master Plan | 17 will begin a community effort to link the unique natural and recreational resources of the river with community and economic development in adjacent neighborhoods to form a single "National Great River Park."

Phase Description	Financing Source	Priors	2008 Proposed	2009 Tentative	2010 Tentative	2011 Tentative	2012 Tentative	Total (not including priors)
Other	Capital Imp. Bonds	0	250	0	0	0	0	250
	Total Project Cost	0	250	0	0	0	0	250
Estimated Impact on Operating Budget			0.0	0.0	18.0	18.0	18.0	

Project: Outdoor Court Restoration Program

Location: Citywide

Log No.: CF-6600833

Activity No.: 3T124

Department: Parks and Recreation

Contact: Jody Martinez

District: Citywide

Description:

This proposal is to continue the annual program begun in the 1996-1997 budget to systematically resurface or replace, if necessary, the 101 tennis courts and 10 practice tennis courts, and broaden the program to include the 41 outdoor basketball courts, and increase the requested budget to \$250,000 per year.

Justification:

The program was reduced for the 2006-07 budget. The program needs to be extended to recondition/replace recreational tennis courts throughout the City, as described in the 1994 Tennis Court Evaluation report prepared at the request of the City Council and Division of Parks and Recreation. The outdoor basketball courts provide valuable recreation opportunities to the public, and need a systematic program to rebuild/resurface these courts to keep them in a safe and useable condition.

Phase Description	Financing Source	Priors	2008 Proposed	2009 Tentative	2010 Tentative	2011 Tentative	2012 Tentative	Total (not including priors)
Const-Plans/Spec's	Capital Imp. Bonds	0	20	20	20	20	20	100
Construction/Rehab	Capital Imp. Bonds	0	224	224	224	224	224	1,120
Inspection	Capital Imp. Bonds	0	7	7	7	7	7	35
	Total Project Cost	0	251	251	251	251	251	1,255

Project: Pks & Rec Grant Prep/Preliminary Design Investigations-Add

Location: Citywide

Log No.: CF-6600834

Activity No.: 3T097

Department: Parks and Recreation

Contact: Jody Martinez

District: Citywide

Description:

Salaries of professional design staff within Parks and Recreation are not funded through the General Operating Budget. Instead, their time is charged by the hour to projects which have been approved and funded through CIB, Metro Parks, Federal and State Grants, and other sources. This is an existing annual program that is currently funded at \$30,000/yr. We are proposing an increase to \$60,000/year to cover the basic cost of services requested and provided.

Justification:

There has been a significant increase in the scope and quantity of proposals requiring design staff to provide professional design expertise for projects which are in the very early stages of planning and are as yet unfunded. (The Bridges or the Ford Plant site for example.) Also, administrative services such as CIB proposal and cost estimate preparation, as well as necessary research and provision of materials such as mapping and graphics necessary to supplement grant submittals are also necessary services. This program will allow design staff to provide this critical planning and design assistance required for these priority projects.

Phase Description	Financing Source	Priors	2008 Proposed	2009 Tentative	2010 Tentative	2011 Tentative	2012 Tentative	Total (not including priors)
Design	Capital Imp. Bonds	0	30	30	30	30	30	150
	Public Improv. Aid	0	30	30	30	30	30	150
	Total Project Cost	0	60	60	60	60	60	300

Project: Citywide Tree Planting Program

Location: Citywide

Log No.: CF-6600835

Activity No.: 3T077

Department: Parks and Recreation

Contact: Jody Martinez

District: Citywide

Description:

Planting of approximately 2,500 deciduous trees, 2 inch to 2 1/2 inch caliper, balled and burlapped, and approximately 50 evergreens, balled and burlapped.

Justification:

The purpose of this program is to continue and supplement replacement of boulevard trees and trees on parkland lost to disease, age, storm damage, construction, drought or other causes, including restoration following removal of exotic/invasive species.

Phase Description	Financing Source	Priors	2008 Proposed	2009 Tentative	2010 Tentative	2011 Tentative	2012 Tentative	Total (not including priors)
Const-Plans/Spec's	Capital Imp. Bonds	0	35	35	35	35	35	175
Trees	Capital Imp. Bonds	0	315	315	315	315	315	1,575
	Total Project Cost	0	350	350	350	350	350	1,750

Project: Children's Outdoor Play Area Improvements

Location: Citywide

Log No.: CF-6601054

Activity No.: 3S151

Department: Parks and Recreation

Contact: Jody Martinez

District: Citywide

Description:

This proposal is to establish an annual program to facilitate the systematic replacement, renovation and/or retrofitting of children's play areas.

Justification:

There are 78 children's play areas in the Saint Paul parks and recreation system; nearly 20% of them need to be replaced and many others need retrofitting/renovation of their play components. An annual program will provide resources not otherwise available to Parks and Recreation, making it possible to update all or parts of play areas as needed to respond to equipment breakdowns and safety issues, thus extending the useful life of these areas.

Phase Description	Financing Source	Priors	2008 Proposed	2009 Tentative	2010 Tentative	2011 Tentative	2012 Tentative	Total (not including priors)
Const-Plans/Spec's	Capital Imp. Bonds	65	20	20	20	20	20	100
Construction/Rehab	Capital Imp. Bonds	738	205	205	205	205	205	1,025
Inspection	Capital Imp. Bonds	40	10	10	10	10	10	50
Design	Capital Imp. Bonds	56	15	15	15	15	15	75
	Total Project Cost	899	250	250	250	250	250	1,250

Project: Asphalt Restoration and Replacement Program

Location: Citywide

Log No.: CF-6601722

Activity No.:

Department: Parks and Recreation

Contact: Jody Martinez

District: Citywide

Description:

This proposal continues the program established in 1996-97 budget to systematically resurface the over 50 miles of paved paths and trails in the City's park system, to broaden the program to include asphalt-paved site and building access routes and parking, and increase the requested budget to \$250,000 per year (previously \$66,000 for trails only). To the extent that grants may be available for trail work, funds appropriated under this program can be used to match the applicable grants to the City's benefit.

Justification:

As asphalt paving on City park system paths, trails, access routes, and parking areas continues to age it develops cracks and surface roughness, and needs to be resurfaced in order to keep them in an attractive, safe and useable condition, and to avoid accessibility isues. The oldest paving in the system is over 25 years old. Use of Park facilities, walking, hiking, and bicycling activities continue to increase in popularity and all require safe and smooth access.

Phase Description	Financing Source	Priors	2008 Proposed	2009 Tentative	2010 Tentative	2011 Tentative	2012 Tentative	Total (not including priors)
Const-Plans/Spec's	Capital Imp. Bonds	0	25	25	25	25	25	125
Construction/Rehab	Capital Imp. Bonds	0	220	220	220	220	220	1,100
Inspection	Capital Imp. Bonds	0	5	5	5	5	5	25
	Total Project Cost	0	250	250	250	250	250	1,250

Project: Park and Library Facility Maintenance

Location: Citywide

Log No.: SU-6601982

Activity No.:

Department: Parks and Recreation

Contact: Dede Demko

District: Citywide

Description:

Provide resources identified specifically for maintenance of the City's over 50 library and recreation center buildings which are in need of many upgrades and repairs.

Justification:

The City's Capital Maintenance Program serves all City departments. The current list of maintenance needs (citywide) greatly exceed the amount of funding available. This request will provide funding specifically for the purpose of library and recreation centers to ensure that these building are being maintained at an appropriate level.

Phase Description	Financing Source	Priors	2008 Proposed	2009 Tentative	2010 Tentative	2011 Tentative	2012 Tentative	Total (not including priors)
Construction/Rehab	Capital Imp. Bonds	0	1,000	0	500	500	500	2,500
	Total Project Cost	0	1,000	0	500	500	500	2,500

Project: Riverview Commercial Club Site Reconstruction

Location: The SW corner of the Cesar Chavez/Robert intersection.

Log No.: RE-0301855

Activity No.:

Department: Planning and Economic Development

Contact: Marshall Turner

District: 03

Description:

Revitalize the SW corner of Cesar Chavez and Robert by developing a commercial or mixedused building that contributes to the uniquesness and vibrancy of the District del Sol Commercial Corridor.

Justification:

The Riverview Commercial Club has sat vacant for over 20 years. During that time, the building has fallen into a state of complete disrepair. The structure posses a health and safety risk, and is frequently vandalized. It contributes to neighborhood problems by acting as an unauthorized shelter for transients/homeless. The current site is perhaps the most important portal into the District del Sol Commercial Corridor, and a key entrance into the city of St. Paul. Currently, the Cesar Chavez/Robert intersection is greatly underutilized. This project will serve as a catalyst for the continued development of this important node.

Phase Description	Financing Source	Priors	2008 Proposed	2009 Tentative	2010 Tentative	2011 Tentative	2012 Tentative	Total (not including priors)
Acq/Demolition/Reloc	Comm Dev. Block Grnt	0	275	0	0	0	0	275
	Total Project Cost	0	275	0	0	0	0	275

Project: Frogtown Facelift Rehab Loan Program

Location: District 7 boundaries

Log No.: RE-0701802

Activity No.:

Department: Planning and Economic Development

Contact: Stephanie Hawkinson

District: 07

Description:

The requested funds would provide on going funding to our Facelift Rehab Loan Program. The program was started in 1997 to provide low income homeowners with a low interest loan/grant to make necessary repairs to their homes. The program serves as the foundation of our rehab lending work serving families who are at 80% or less of the metro wide median income. The program is designed to allow residents to borrow up to \$30,000 -1/3 of the funds are forgiven over 5 years as long as they continue to live in and own the home, 1/3 is due on the sale of the home, the final 1/3 is repaid at 5% interest over 12 years, so monthly payments end up around \$92 per month, instead of nearly \$250/month on a traditional loan. The program has close over 140 loans to date. This has resulted in an investment of over \$2.9 million dollars in the community.

Justification:

Facelift is an integral part of reinvesting in Frogtown. Frogtown for many years was written off as a crime haven. The people were trash, the neighborhood was full of junk, and the housing was run down. The community has worked hard to make positive changes. Unfortunately, Frogtown still faces many challenges. Owners buy and stay in Frogtown because it is affordable, but most homes are a 100+ years old and require a lot of deferred maintenance and owners soon face leaking pipes, broken boilers, and worn-out roofs. These owners struggle to find the funds to make basic repairs. They simply can't afford a traditional loan to make repairs that improve the long-term quality of the house. These homes without quality repairs will continue to slowly rot away. This results in poor living conditions for families and the continued downfall of the Frogtown housing stock.

Phase Description	Financing Source	Priors	2008 Proposed	2009 Tentative	2010 Tentative	2011 Tentative	2012 Tentative	Total (not including priors)
Construction/Rehab	Comm Dev. Block Grnt	200	200	200	0	0	0	400
Total Project Cost		200	200	200	0	0	0	400

Project: Frogtown Flexible Fund for Housing Development

Location: GFCDC's Service Area, District 7 boundaries

Log No.: RE-0701803

Activity No.:

Department: Planning and Economic Development

Contact: Stephanie Hawkinson

District: 07

Description:

GFCDC is seeking grant funds for its Frogtown Flexible Fund for Housing Redevelopment. This funding is critical to the redevelopment of the Frogtown community as it will give GFCDC the flexibility needed to improve the condition of housing stock through a variety of methods including acquistion of vacant lots or existing houses, relocation of tenants only if necessary, demolition of dilapidated properties where rehab is financially unfeasible, gap financing for new construction on vacant lots or rehabilitation of existing houses and gap to provide long-term affordability. GFCDC will target resouces on main corridors and high crime areas within the neighborhood. GFCDC's redeveloped properties will be sold at prices affordable to low and low-moderate income families, selling at either appraised market values or below appraised values. When feasible, GFCDC will place properties in a land trust to provide permanent afforadability. Flexible funding will enable GFCDC to provide quality, durable housing.

Justification:

With the number of foreclosures and vacant, abandoned properties on the rise, problem properties continue to plaque the Frogown community. The problem is projected to worsen due to the slow down of the real estate market and the increase in foreclosures. Many of these houses are in severly dilapidated condition and are magnets for criminal activity. For GFCDC, being able to buy privately owned houses located in key development areas for either renovation or demolition is essential. The neighborhood's redevelopment goals depend upon flexible funds that give GFCDC the ability to complete in the real estate market and buy existing houses for restoration and preservation. Providing high quality new and renovated homes would support the proposed light rail along the Central Corridor, which is anticipated to have three transit stops within the neighborhood. GFCDC must become more aggressive in the fight for a safe and stable community.

Phase Description	Financing Source	Priors	2008 Proposed	2009 Tentative	2010 Tentative	2011 Tentative	2012 Tentative	Total (not including priors)
Acq/Demolition/Reloc	Comm Dev. Block Grnt	150	150	150	0	0	0	300
	Total Project Cost	150	150	150	0	0	0	300

Project: East Side Home Improvement Revolving Loan Fund

Location: Dayton's Bluff: East of Mounds Blvd., south of the Burlington Norhtern

Railroad Corridor, west of Johnson Pkwy.,

Log No.: RE-5501771

Activity No.:

Department: Planning and Economic Development

Contact: Tom Sanchez

District:

04 05

Description:

The East Side RLF provides a comprehensive package of services to retain and promote safe and affordable homeownership. Services include: home inspections, lead paint risk assessments, writing rehab specifications, assistance in obtaining construction beds, construction monitoring, construction escrow management, lead clearance testing, loan processing, financial counseling and the provision of below market interest rate loans to owner occupant households unable to obtain affordable conventional financing. Using CDBG funds for rehab financing allows access to a wide variety of public and private resources that are "packaged" with RLF loans. This results in added leverage and neighborhood impact. Partnership with private lenders, the MHFA, Neighborhood Reinvestment Corporation and others is fully utilized to maximize investment dollars that enable homeowners/homebuyers to rehab, refinance/rehab or purchase/rehab a home. Our joint request for CIB/CDBG funding is \$1,000,000 (Dayton's Bluff: \$500,000/\$250,000 per year, and Payne/Phalen: \$500,000/\$250,000 per year).

Justification:

With a large aging housing stock (8,835 units built in 1939 or earlier) and the need to maintain and encourage homeownership in both neighborhoods, DBNHS and ESNDC plan to continue our partnership to deliver housing rehabiliation services, to low/moderate income homeowners, in Citizen Participation Districts 4 and 5. This partnership allows us to share expertise and capacity, while permitting independent neighborhood target area focuses. According to the 2000 census 5,365 for 55% of the owner occupied housing units, in our two neighborhoods, are owned by households with annual incomes at or below 80% of the AMI. Housing condition surveys continue to show there is a huge need for housing rehabilitation investment. While significant progress has been made in areas targeted through the program, because so many housing units need rehabilitation and so many homeowners have low/moderate incomes, the need for affordable RLF financing and construction services is ongoing.

Phase Description	Financing Source	Priors	2008 Proposed	2009 Tentative	2010 Tentative	2011 Tentative	2012 Tentative	Total (not including priors)
Construction/Rehab	Comm Dev. Block Grnt	400	400	400	0	0	0	800
	Total Project Cost	400	400	400	0	0	0	800

Project: Economic Development Fund

Location: East of Johnson Parkway, North of I-94

Log No.: RE-5501773

Activity No.:

Department: Planning and Economic Development

Contact: Sheri Pemberton-Hoiby

District:

01

02 04 05

Description:

To provide loans and loan guarantees to businesses located in the service area and/or to identify blighted, marginal retail buildings, acquire and prepare for reuse or demolition. The Economic Development - Loan Leverage fund is designed to target small to medium service, retail or manufacturing businesses that both provide service to the neighborhood and the opportunity for employment. Eligible uses include site acquisition, construction, machinery, working capital and site improvements. A budget of \$200,000 for 2008 and \$200,000 for 2009 is requested for this program.

Justification:

According to the 2000 census data, District 2 Community Council area was the second largest in population (almost 10%) and was one of the more diverse (10% of the non-English speaking adults) but District 2 had the fewest number of jobs in the City of St. Paul. Less that 1% of those employed in St. Paul working in the District 2 area (50% less that the next lowest area of the city). Creating employment opportunities in this area of the city is clearly needed. The White Bear Avenue Plan and the Hillcrest Small Area planning process has identified the overabundance of marginal retail space as a major hindrance to the redevelopment of White Bear Ave. The reuse of these properties as office, service or more dynamic retail will radically improve the business climate in the area. Utilizing the fund for short-term acquisition of targeted blighted properties will dramatically reduce the costs of redevelopment in the area. It facilitates the comunity's abillity to respond to opportunity.

Phase Description	Financing Source	Priors	2008 Proposed	2009 Tentative	2010 Tentative	2011 Tentative	2012 Tentative	Total (not including priors)
Acq/Demolition/Reloc	Comm Dev. Block Grnt	200	200	200	0	0	0	400
	Total Project Cost	200	200	200	0	0	0	400

Project: Home Improvement Plus Location: St. Paul's East Side	Log No.: RE-5501806 Activity No.:	
Location. St. Faul's East Side	Department: Planning and Economic Development Contact: Sheri Pemberton-Hoiby	District:
Description:	Justification: Home Improvement Plus is an effective means of neighborhood stabilization and	02 04
offer a variety of options to low and moderate income homeowners. Eligible improvements	revitalization. Deferred maintenance of moderate housing leads to the deterioration of a	05

include exterior improvements, code improvements, and value added improvements. The neighborhood. These modest loans, used frequently for roofs, siding or window program requires that all health and safety improvements needs be met before other improvements are funded. Low interest loan rates vary based on the clients income level. A budget of \$150,000 for FY 2008 and \$250,000 for FY 2009 is requested.

replacements, help maintain the quality of the housing stock as well as the overall impression of the neighborhood. New homeowners or those with limited equity often have no options for financing. This program creates options for those homeowners with moderate means to be able to improve their homes.

Phase Description	Financing Source	Priors	2008 Proposed	2009 Tentative	2010 Tentative	2011 Tentative	2012 Tentative	Total (not including priors)
Construction/Rehab	Comm Dev. Block Grnt	150	150	150	0	0	0	300
	Total Project Cost	150	150	150	0	0	0	300

Project: Sparc Deferred Loan Program

Location: Hamline Midway, North End, and South Como Neighborhoods

Log No.: RE-5501867

Activity No.:

Department: Planning and Economic Development

Contact: Paul Mordorski

District:

06 11

Description:

Sparc will provide and manage home improvement loans for the residents of the Hamline Midway, North End, and South Como neighborhoods. The loans are largely intended for exterior improvements. To that extent, generally 75% of the funds shall be used for exterior improvements while 25% can be used for interior improvements. Funds will be structured as forgivable loans (50% of loan) with a five year residency requirement and the balance as a deferred loan due on sale (50% of loan). Those earning more that 80% of the Twin Cities Area Median Income (AMI) will not be eligible. Those earning between 50-80% of AMI must provide a 50% match of total project costs. Those earning between 30-50% of AMI, a 25% match, and those earning less that 30% AMI will not be required to match loan funds.

Justification:

Sparc serves neighborhoods in St. Paul that contain very old housing stock - nearly 50% of all owner occupied single family homes were built prior to 1949 - inhabited predominantly by low income families. According to an analysis of the 2000 US Census performed by Excensus, 34.3% of North End/South Como homeowner households earn an annual income of less that \$40,000 while the same was true for 32.4% of Hamline Midway homeowner households. In addition, Sparc performed a Housing Condition Survey of the Hamline-Medway neighborhhod in 2002 examining the exterior condition of all residential homes. We found that 16% (478 out of 3,030) of the homes examined were rated "below average" or "poor". While Sparc offers a wide variety of home improvements programs, we still have many clients that we are not able to serve. This program will serve very low income homeowners who would not otherwise be able to afford critical home repairs.

Phase Description	Financing Source	Priors	2008 Proposed	2009 Tentative	2010 Tentative	2011 Tentative	2012 Tentative	Total (not including priors)
Construction/Rehab	Comm Dev. Block Grnt	250	250	250	0	0	0	500
	Total Project Cost	250	250	250	0	0	0	500

Project: Home Improvement Lending Program

Location: City of St. Paul.

Log No.: RE-6601753

Activity No.:

Department: Planning and Economic Development

Contact: Paul Mordorski

District: Citywide

Description:

CNHS has provided home improvement funds and rehab assistance to St. Paul home owners for 25 years using a combination of CDBG, HOME, AHP and other sources. As St. Paul's housing stock ages, repaires become increasingly costly causing many home owners to put off necessary repairs. CNHS throught the use of CDBG funds and other sources provide St. Paul home owners with low interest loans, deferred loan, rehab assistance and project management. CNHS targets families whose income is at or below 80% of the HUD CDBG guidelines. CNHS request funds from the City of St. Paul to continue home improvement loans that address the home improvement requirements of the aging housing stock of low-income famillies withing the Clty of St. Paul.

Justification:

St. Paul has an aging housing stock, low and moderate income home owners who defer maintenance due to increasing costs and limited financial resources. Unscrupulous lenders leave home owners vulnerable to high interest loans, often with variable interest rates and the increased likelihood of mortage default. CNHS provides low and moderate income families home improvement loans at interest rates often will below market, with terms that fit the home owners budget and credit situation. Well maintained homes add to the cities tax base, family pride and neighborhood stability.

Phase Description	Financing Source	Priors	2008 Proposed	2009 Tentative	2010 Tentative	2011 Tentative	2012 Tentative	Total (not including priors)
Construction/Rehab	Comm Dev. Block Grnt	250	281	318	0	0	0	599
	Total Project Cost	250	281	318	0	0	0	599

Project: Invest St. Paul: Home Purchase and Rehab. Fund

Location: Citywide & Invest St. Paul Target Areas

Log No.: RE-6601807

Activity No.:

Department: Planning and Economic Development

Contact: Gary Peltier

District: Citywide

Description:

This is a flexible source of financing to primarily assist home buyers, home owners, and small rental property owners (1-4 units) in the purchase or refinancing and rehabilitation of their homes. Eligible uses of funds are all uses defined as eligible under CDBG rules as they pertain to the purchase, rehabilitation, relocation, and refinancing of residential properties. Loans and grants are used for, but not limited to: rehabilitation and related costs, purchase or refinancing and rehabilitation financing costs, gap financing related to rehabilitation, historic preservation, code enforcement and the treatment of hazardous materials. The flexible funds address the rehabilitation needs of new and existing home owners, and the home improvements needs for single family and small rental property owners. The primary use of the flexible funds include the existing Single Family Deferred (due on sale) Home Improvement Loan Program administered by PED's Home Loan Fund, and existing and new programs administered by Community Development Corporation (CDC's). It is envisioned part of all of the funds will be targeted to homeowners in selected Invest St. Paul target areas.

Justification:

There are a number of households that are not able to afford or access traditional lender financing for home improvements and home purchase and rehabilitation. Reasons include lack of sufficient income, credit and employment stability. Private lenders are often unwilling to provide small home improvement loans. The City has a strong interest in ensuring that the existing housing stock is well maintained. Rehabilitation programs are often targeted along with other development activities to make a larger impact in the neighborhood-this is especially true with the current Invest St. Paul initiative.

Phase Description	Financing Source	Priors	2008 Proposed	2009 Tentative	2010 Tentative	2011 Tentative	2012 Tentative	Total (not including priors)
Construction/Rehab	Comm Dev. Block Grnt	1,625	1,000	1,000	0	0	0	2,000
	Total Project Cost	1,625	1,000	1,000	0	0	0	2,000

Project: Invest St. Paul: Housing Real Estate Dev. Fund

Location: Citywide & Invest St. Paul Target Areas

Log No.: RE-6601808

Activity No.:

Department: Planning and Economic Development

Contact: Gary Peltier

District: Citywide

Description:

This is a flexible source of financing to primarily assist in the development of major new or rehabilitated housing projects. Eligible uses of funds are all uses defined eligible under CDBG rules as they pertain to acquisition and related costs, relocation, demolition, site preparation, public improvements, rehabilitation and new construction, and all financial and other related costs that are part of the total development cost of a housing project. The funds address a variety of housing real estate development opportunities in city neighborhoods. The specific project use of the funds is determined by Mayor, City Council/HRA and neighborhood priorities.

Justification:

Real estate development is dependent on many varieties, including: market conditions, affordability objectives and priorities, availability of private debt and equity financing, and developer interest and capacity. It is diffucult to predict when specific development opportunities will mature to a point that committing financing is appropriate. There are great housing needs in the city and neighborhoods, and certain target groups including: very low income residents, homeless individuals and famililes, immigrants, seniors and others. Housing needs also include the need for rehabilitation and stabilization of existing housing, new development, and creating new affordable housing opportunities. These funds will facilitate providing quality housing in city neighborhoods for a wide spectrum of individuals and families.

Phase Description	Financing Source	Priors	2008 Proposed	2009 Tentative	2010 Tentative	2011 Tentative	2012 Tentative	Total (not including priors)
Construction/Rehab	Comm Dev. Block Grnt	1,150	506	506	0	0	0	1,012
	Total Project Cost	1,150	506	506	0	0	0	1,012

Project: Invest St. Paul: Community Collaboration for Home Ownership

Location: Citywide & Invest St. Paul Target Areas

Log No.: RE-6601809

Activity No.:

Department: Planning and Economic Development

Contact: Gary Peltier

District: Citywide

Description:

This is a flexible source of financing to primarily assist in the development of home ownership opportunities. Along with private developers and home owners, PED is working in collaboration with a number of Community Delvelopment Corporations (CDCs), including Habitat for Humanity, to newly construct or rehabilitate vacant houses and create new ownership opportunities. During the past few years, the collaboration with the CDCs includes a partnership with three major funders in addition to the City/HRA: the Minnesota Housing Finance Agency (MHFA), the Metropolitan Council, and the Family Housing Fund. The flexible funds assist in the development of a variety of housing types including single family detached homes, duplexes, town homes and row houses. Eligible uses of funds are uses defined eligible under the CDBG rules as they pertain to the acquisition, relocation, demolition, site preparation, rehabilitation including historic preservation, treatment of hazardous materials, new construction, financing and related costs. Funds are primarily used to pay the value gap between the total development cost and the appraised market value of the unit.

Justification:

There are vacant houses and vacant lots that require rehabilitation and new construction in the city. The treatment of vacant houses and lots is an essential part of improving and strengthening city neighborhoods. It also increases community development capacity in city neighborhoods, reduces blight and enhances the quality of life in city neighborhoods.

Phase Description	Financing Source	Priors	2008 Proposed	2009 Tentative	2010 Tentative	2011 Tentative	2012 Tentative	Total (not including priors)
Construction/Rehab	Comm Dev. Block Grnt	500	500	500	0	0	0	1,000
	Total Project Cost	500	500	500	0	0	0	1,000

Project: Invest St. Paul: Commercial Corridor and Citywide Econ. Dev.

Location: Citywide & Invest St. Paul Target Areas

Log No.: RE-6601810

Activity No.:

Department: Planning and Economic Development

Contact: Marie Franchett

District: Citywide

Description:

Flexible gap financing will be used to assist businesses with working capital, business expansion, property acquisition, rehabilitation, energy conservation improvements, leasehold improvements, public improvements and development projects on a citywide basis. Funds will be prioritized to achieve the goals of Invest St. Paul program which seeks to target City resources in a coordinated, concentrated and comprehensive manner that will improve the lives of all St. Paul citizens. Funds will be used to revitalize commercial corridors and for key development projects. Priority will be given to projects that maximize job creation and retention. A portion of the funds will be targeted to the Central Corridor to assist businesses that need to make investments in preparation for the Light Rail Transit (LRT) Project.

Justification:

Due to high financing and construction costs, small and mid-sized businesses often need financial assistance to implement their commercial real estate and business start up or expansion plans. By providing gap financing for our small and mid-sized businesses along commercial corridors, and financing for the rehabilitation of vacant, deteriorated and underutilized buildings, we will stabilize and revitalize the urban fabric of our neighborhoods. Funding for energy efficient improvements will increase businesses profitability, growth capacity and reduce energy consumption. Financial assistance to businesses located within St. Paul's neighborhoods will result in job creation and retention in areas where it is most needed. The LRT project will have light rail, small businesses, especially minority businesses, will need assistance to upgrade, purchase and/or expand their businesses. It is imperative that small and minority owned businesses be provided with the financial assistance they need to survive and thrive along University Avenue.

Phase Description	Financing Source	Priors	2008 Proposed	2009 Tentative	2010 Tentative	2011 Tentative	2012 Tentative	Total (not including priors)
Construction/Rehab	Comm Dev. Block Grnt	500	500	500	0	0	0	1,000
	Total Project Cost	500	500	500	0	0	0	1,000

Project: Invest St. Paul: Small Business Assistance Program

Location: Invest St. Paul Target Areas

Log No.: RE-6601811

Activity No.:

Department: Planning and Economic Development

Contact: Readus Fletcher

District: Citywide

Description:

The goal of Small Business Assistance Program is to provide a select number of small businesses with technical assistance tools, no interest loans, and new employee wage subsidies and work readiness training. Participating businesses and 50% of the new employees will be located in Invest St. Paul Targeted Districts and Wards. Businesses will be expected to participate in business opportunites generated by CIB projects. Budget proposal projects ten businesses and 20 new employees will successfully participate in the program.

Justification:

Small Business Assistance Program is needed to expand economic opportunities and create healthier communities and health living. The Brookings Institution Mind the Gap report on Reducing Disparities to Improve Regional Competitiveness in the Twin Cities, reducing disparities among local business entrepreneurs and residents will make our region stronger and more competitive. We believe this will have a direct impact on our local community. Local Minority Business Enterprises (MBE's), Women Business Enterprises (WBE's) and people with disabilities that employ low income residents will have capacity to negotiate, bid, and be awarded CIB generated business opportunities.

Phase Description	Financing Source	Priors	2008 Proposed	2009 Tentative	2010 Tentative	2011 Tentative	2012 Tentative	Total (not including priors)
Construction/Rehab	Capital Imp. Bonds	0	0	300	0	0	0	300
	Total Project Cost	0	0	300	0	0	0	300

Project: Neighborhood Revitalization Fund

Location: Various sites identified within strategic and targeted redevelopment area

identified through small area plans.

Log No.: RE-6601846

Activity No.:

Department: Planning and Economic Development

Contact: Sheri Pemberton-Hoiby

District: Citywide

Description:

There are a number of sites that become available within identified neighborhood strategic plan corridors and/or identified through neighborhood small area plans or targeted neighborhood development areas. The plans addresses a comprehensive effort in a concentrated area due to blight or underutilized/obsolete uses that need to be redeveloped. The plans may include addressing a number of properties in the area. The sites may become available before all parts of a project are put together and by not taking advantage of properties when they are vacant and/or available for sale in these designated areas or corridors. This can increase costs by 25-50% for development. This increase can be created by a variety of issues; (1) a vacant property could become occupied by a minimal use increasing costs both in acquisition and relocation; (2) as the neighborhood improves the areas targeted as vacant, underutilized, incompatible uses, etc. also increase in value. This then increases the costs of development/revitalization to the neighborhood and the City as additional financing assistance. This proposal provides for a funding source to acquire properties that are located in designated areas where it is anticipated a total land use change will occur; buildings are obsolete and can not be utilized for the highest potential to benefit the neighborhood and City. The Neighborhood Revitalization Fund is considered an interim source to acquire identified properties at a more reasonable value wh

Justification:

By not being in a position to take advantage of purchase of these types of properties when available in targeted areas, it has been proven that the neighborhood and City/HRA have incurred extensive additional costs both in relocation and acquisition values. It has been proven that responding to these early opportunities can minimize the development cost by 20-40%.

Phase Description	Financing Source	Priors	2008 Proposed	2009 Tentative	2010 Tentative	2011 Tentative	2012 Tentative	Total (not including priors)
Acq/Demolition/Reloc	Comm Dev. Block Grnt	500	500	500	0	0	0	1,000
	Total Project Cost	500	500	500	0	0	0	1,000

Project: Central District Patrol Station

Location: North of Pennsylvania Ave by Western to Sylvan and Maryland

Log No.: CF-5501844

Activity No.:

Department: Police

Contact: Cmdr Kathy Wuorinen

District:

06 07

Description:

The police department, with the assistance of P.W. Real Estate Section and Design Group, is proposing relocating the Central District Office back into the community it serves. The Central District is currently located on the 1st floor of the Griffin Building. The space the district occupies is already over capacity for the personnel assigned there, as is the parking at this site. The department will be expanding personnel that will include additions to the Central District.

The first step in this process would be the locating of land/site and establishing a development plan. The Central District is interested reviewing possible locations and acquiring property in the Rice Street area. The site would need to be large enough to sustain a police district office to house the Central District officers, vehicles, and administrative offices.

Justification:

In 2003, the Central District Patrol office was moved from its leased space at Rice and Arlington because the building it was housed in was deteriorated, and undersized in both working and parking space. Adequate space could not be located at the time and the decision was made to close the facility and move the District into the newly constructed Police Headquarters at 367 Grove Street. The move attracted much attention and neighbors felt the move "abandoned" the North End neighborhoods. The current facility is ineffective for the community policing model used by the police department in it's efforts to provide public safety.

If approved, the building would act as an anchor point for the neighborhoods, allow 24/7 police presence in the Rice Street area, aid police and residents in stabilization of a transitional area, and show the City's commitment to the north end area.

Phase Description	Financing Source	Priors	2008 Proposed	2009 Tentative	2010 Tentative	2011 Tentative	2012 Tentative	Total (not including priors)
Preliminary Design	Capital Imp. Bonds	0	50	0	0	0	0	50
Total Project Cost		0	50	0	0	0	0	50

Project: Uninterrupted Power Supply System

Location: 367 Grove Street

Log No.: SU-6601943

Activity No.:

Department: Police

Contact: Cmdr Kathy Wuorinen

District: Citywide

Description:

Currently, the St Paul Police department has only one Power Supply (PS) system to run the public safety dispatch system. We are proposing an Uninterrupted Power Supply (UPS) through the use of a redundant system with paralleling gear. There would be a need for the purchase and installation of a power source and wiring to connect the systems to the CAD.

Justification:

Currently, the St Paul Police department has only one Power Supply (PS) system. If this system fails, which has happened, we have no back up system for the Computer Aided Dispatch (CAD) system. The CAD system is directly linked with the communications center that is used to dispatch all public safety services. As part of a joint powers agreement with Ramsey County for the new 911 center, the City of St Paul is responsible for the installation and service of the CAD system. If the power supply from to the CAD is interrupted for any period of time, data can be lost and the ability to view 911 calls in the computer system is hindered resulting in an inability to dispatch public safety services where needed.

Phase Description	Financing Source	Priors	2008 Proposed	2009 Tentative	2010 Tentative	2011 Tentative	2012 Tentative	Total (not including priors)
Equipment/Furnishing	Capital Imp. Bonds	0	50	0	0	0	0	50
	Total Project Cost	0	50	0	0	0	0	50

Project: Maryland Avenue - Phalen Village Left Turn Lanes

Location: Maryland Avenue from Clarence Street to Prosperity Avenue

Log No.: SU-0201903

Activity No.:

Department: Public Works **Contact:** Brian Vitek

District: 02

Description:

Now that Phalen Boulevard has been completed, left turn lanes are needed for west bound Maryland Avenue to south bound Phalen Boulevard at Clarence Street and Prosperity Avenue. Install left turn lanes on westbound and eastbound Maryland at Clarence Street and Phalen Boulevard intersections. This proposal will fund the City's share of the project which will be administered by Ramsey County.

Justification:

Phalen Boulevard was the largest Public Works project to be completed within the last ten years. Traffic from the Hillcrest and Hazel Park areas that previously traveled either west on Maryland Avenue, or south on White Bear to connect with the freeway system (to travel south on 35E or west on 94) is now on Phalen Boulevard. Traffic from these neighborhoods reaches Phalen Boulevard by traveling west on Maryland Avenue and turning south on either Clarence Street or Prosperity Avenue. Neither intersection currently has left turn lanes, or a left turn signal. The intersection of Maryland and Prosperity had the thirty-sixth highest number of traffic accidents in 2006 and the twenty-eighth highest amount of accidents over the last 3 years. This stretch of Maryland experiences high east-west traffic (14,000) and moderate north-south traffic flow. There were 14 accidents at Prosperity and 11 accidents at Clarence within the last year.

Phase Description	Financing Source	Priors	2008 Proposed	2009 Tentative	2010 Tentative	2011 Tentative	2012 Tentative	Total (not including priors)
Preliminary Design	Municipal State Aid	20	0	0	0	0	0	0
Const-Plans/Spec's	Municipal State Aid	0	40	0	0	0	0	40
Acq/Demolition/Reloc	Municipal State Aid	0	0	100	0	0	0	100
Construction/Rehab	Municipal State Aid	0	0	0	500	0	0	500
	Total Project Cost	20	40	100	500	0	0	640

Project: South Wabasha "Green" Stairway Reconstruction

Location: Prospect Boulevard to Wabasha Street - the Green Staircase located at

the base of the bluff.

Log No.: SU-0301142

Activity No.:

Department: Public Works

Contact: Kevin Nelson

District: 03

Description:

Reconstruct the South Wabasha "Green" Stairway Tower to provide a stair system that is structurally and functionally safe.

Justification:

The South Wabasha "Green" Stair Tower is 90 years old. The main structural members continue to deteriorate, despite efforts by Public Works Bridge Maintenance to make timely repairs. The present structure does not meet current codes for stair treads and railing heights. Rehabilitation of the existing stairway is not an option. The stairs are used frequently and should be reconstructed to comply with current structural and safety codes.

Phase Description	Financing Source	Priors	2008 Proposed	2009 Tentative	2010 Tentative	2011 Tentative	2012 Tentative	Total (not including priors)
Construction/Rehab	Federal Discretnry	0	0	0	0	1,700	0	1,700
Inspection	Capital Imp. Bonds	0	0	0	0	170	0	170
Design	Capital Imp. Bonds	0	60	0	200	0	0	260
Total Project Cost		0	60	0	200	1,870	0	2,130
Estimated Impact on Operating Budget			0.0	0.0	0.0	-12.0	-12.0	

Project: West Winifred Street Lights

Location: West Winifred Street from Humboldt Avenue to Ohio Street.

Log No.: SU-0301747

Activity No.:

Department: Public Works

Contact: Brian Vitek

District: 03

Description:

Obtain new street lighting for West Winifred Street. The old, sparse and often flickering telephone-pole lights are run down and look like highway or thoroughfare lighting. They are located only at intersections and there is only one light per intersection. Throughout most of the West Side, and on almost every other street west of Stryker, new lights-shorter black metal lamplights, have been installed by the City. These newer, pedestrian-scaled, lights are set much closer to each other than the old lights, for more illumination the entire length of each block.

Justification:

West Winifred Street is an active car, bike, bus, and truck route. Residents or employees getting off a bus, or walking/biking in the evening, face a dark, dangerous situation. A crimial might accost someone in the dark or a bike rider may be unseen by the driver of a vehicle until it is too late. Vandalism is less noticeable and easier to get away with in the dark. Lack of adequate lighting hampers the ability to work with police. Residents, or those using Winifred for travel, cannot report license plate numbers, offer physical descriptions, or warn police, via 911, if someone has a gun because of inadequate lighting. Replacing the old intersection lights with newer lamplights, set closer together, along the length of West Winifred Street, will help resolve these problems.

Phase Description	Financing Source	Priors	2008 Proposed	2009 Tentative	2010 Tentative	2011 Tentative	2012 Tentative	Total (not including priors)
Const-Plans/Spec's	Assessments	0	17	0	0	0	0	17
	Municipal State Aid	0	41	0	0	0	0	41
Construction/Rehab	Assessments	0	70	0	0	0	0	70
	Municipal State Aid	0	162	0	0	0	0	162
Total Project Cost			290	0	0	0	0	290
	Estimated Impact on Operating Budge				2.5	2.5	2.5	

Project: 6th Street Improvements - Maria to Sinnen

Location: East 6th Street between Maria and Sinnen

Log No.: SU-0401916

Activity No.:

Department: Public Works

Contact: Dan Haak

District: 04

Description:

This proposal is for reconstruction of East 6th Street between Maria and Sinnen. The reconstruction would involve rebuilding the street to a width of 38 feet from its current 43 feet and constructing bump-outs to allow a 26-foot wide street at the corners. The project would also include installation of lantern street lighting and boulevard trees, as per standard practice for street reconstruction projects, and resurfacing the road surface.

This issue was to be addressed in the past by a proposal approved by the City Council; however, Mayor Norm Coleman reversed the City Council's and St. Paul Public Works' approval of our proposal to install the traffic diverters. This is seen as a compromise solution to address both the concerns of the neighborhood and area businesses.

Justification:

A study done in October of 1996 found that 11,575 cars traveled on East 6th Street per day. Although partial implementation of traffic calming mechanisms had reduced the number of cars to 6,250 per day, large volumes continue to travel at high speeds, with faster motorists regularly passing slower motorists. Police acknowledge that speed is a problem; however, they do not regularly patrol the area due to the danger. Safety, speed, noise and other quality of life issues have only increased since the original study was completed.

This project will greatly improve pedestrian and motorist safety and will enhance the appearance and livibility of the neighborhood. Extending the boulevards will provide room for trees and will allow grass to grow, adding additional green space. Narrowing of the street and the addition of period lantern lighting will naturally slow traffic by providing a residential feel and not a freeway extension.

Phase Description	Financing Source	Priors	2008 Proposed	2009 Tentative	2010 Tentative	2011 Tentative	2012 Tentative	Total (not including priors)
Preliminary Design	Assessments	0	0	10	0	0	0	10
	Municipal State Aid	0	0	31	0	0	0	31
Const-Plans/Spec's	Assessments	0	0	40	0	0	0	40
	Municipal State Aid	0	0	120	0	0	0	120
Construction/Rehab	Assessments	0	0	201	0	0	0	201
	Municipal State Aid	0	0	603	0	0	0	603
	0	0	1,005	0	0	0	1,005	
	Estimated Impact on Operating Budge				-4.0	-4.0	-4.0	

Project: Payne Avenue Reconstruction and Streetscape

Location: Payne Avenue from Edgerton Street to Bush Avenue

Log No.: SU-0501905

Activity No.:

Department: Public Works

Contact: Mike Klassen

District: 05

Description:

Reconstruct Payne Avenue between Edgerton Street and Bush Avenue. Also replace the deteriorated sidewalk, install bumpouts and a planted center median (where possible), reconstruct and revise the traffic signal and geometrics at Minnehaha (to improve safety), replace the old street lighting system with a historic lighting system (to improve both esthetics and system performance) and install boulevard trees.

Justification:

This segment of Payne Avenue is badly deteriorated and needs to be reconstructed. Payne Avenue was last paved in 1933. The 2006 AADT is 10,625 vehicles. Payne Avenue is classified as a Minor Arterial between Edgerton and Minnehaha and as a Collector north of Minnehaha. Payne Avenue is an important historic residential and commercial corridor that serves the Payne-Phalen neighborhood (population about 31,500).

Phase Description	Financing Source	Priors	2008 Proposed	2009 Tentative	2010 Tentative	2011 Tentative	2012 Tentative	Total (not including priors)
Const-Plans/Spec's	Municipal State Aid	0	300	0	0	0	0	300
Construction/Rehab	Assessments	0	50	0	0	0	0	50
	Municipal State Aid	0	950	0	0	0	0	950
Total Project Cost		0	1,300	0	0	0	0	1,300
Estimated Impact on Operating Budget			0.0	-2.7	-2.7	-2.7	-2.7	

Project: Wheelock Parkway Bridge No. 90396 Replacement

Location: Wheelock Parkway over CP RR between Park and Sylvan

Log No.: SU-0601894

Activity No.:

Department: Public Works

Contact: Kevin Nelson

District: 06

Description:

Reconstruct Wheelock Parkway Bridge 90396 which crosses over a ravine and the CP Railway. The new bridge would provide adequate traffic lanes, bikeway and walkway, and lantern lighting and ornamental metal railings.

Justification:

This bridge is considered to be "structurally deficient" by the State of Minnesota. The bridge is eligible for Federal Bridge Funding and or State Bridge bonding. We will be re-applying for these funds in the coming months. This project has been approved by the CIB Committee for design funding for 2007. We are now asking for the construction funding.

Phase Description	Financing Source	Priors	2008 Proposed	2009 Tentative	2010 Tentative	2011 Tentative	2012 Tentative	Total (not including priors)
Construction/Rehab	Capital Imp. Bonds	0	0	120	0	0	0	120
	Fed. Bridge/RR bonds	0	0	600	0	0	0	600
	State Grants	0	0	150	0	0	0	150
Inspection	Capital Imp. Bonds	0	0	120	0	0	0	120
Design	Capital Imp. Bonds	180	0	0	0	0	0	0
Total Project Cost 186			0	990	0	0	0	990
	Estimated Impact on Operating Budget				-5.0	-5.0	-5.0	

Project: Rice Street Bridge 9470 Replacement

Location: Rice Street from Ivy to Cottage

Log No.: SU-0601912

Activity No.:

Department: Public Works

Contact: Kevin Nelson

District: 06

Description:

Reconstruct Rice Street Bridge 9470 and roadway from Ivy to Cottage. This proposal is to provide matching CIB funding for St. Paul standard lantern lighting and ornamental bridge railing enhancements in accordance with City rules.

Justification:

Rice Street is now a County Road (a turnback from the State of Minnesota). The County has funding secured to replace the bridge and roadway. The City must provide funding for the extra cost of lantern lighting and ornamental bridge railings. The project would continue the streetscaping that has been planned and constructed to the south on Rice Street.

Phase Description	Financing Source	Priors	2008 Proposed	2009 Tentative	2010 Tentative	2011 Tentative	2012 Tentative	Total (not including priors)
Construction/Rehab	Capital Imp. Bonds	0	245	0	0	0	0	245
	MN Dept of Trans.	0	1,000	0	0	0	0	1,000
	Ramsey County	0	1,000	0	0	0	0	1,000
Inspection	Capital Imp. Bonds	0	25	0	0	0	0	25
	Ramsey County	0	200	0	0	0	0	200
Design	Capital Imp. Bonds	0	40	0	0	0	0	40
	Ramsey County	0	350	0	0	0	0	350
Total Project Cost			2,860	0	0	0	0	2,860
	Estimated Impact on Operating Budget			-1.5	-1.5	-1.5	-1.5	

Project: Rice Street and Maryland Avenue Intersection Redesign

Location: Intersection of Rice Street and Maryland Avenue

Log No.: SU-0601913

Activity No.:

Department: Public Works

Contact: Brian Vitek

District: 06

Description:

This project seeks to improve the intersection of Rice Street and Maryland Avenue. This intersection is under built for its current traffic flow. The project would redesign the intersection to handle its heavy traffic, increase pedestrian and vehicle safety, and would improve neighborhood accessibility (currently left turns onto Rice Street are restricted during rush hour). Motorists continue to make left turns during rush hour and therefore increase the risk of accidents. The redesign would create left turn lanes on westbound and eastbound Maryland Avenue at Rice Street. This project consists of three phases; a design process will be completed by the end of 2007, acquisition of right of way to add left turns would be finalized in 2008, and construction is planned for 2009. This proposal will fund the City's share of project, which will be administered by Ramsey County.

Justification:

Currently, the intersection of Maryland Avenue and Rice Street is a problem for motorists and the neighborhood. The existing intersection, which experiences high east-west and north-south traffic flow, does not allow motorists to turn left from Maryland Avenue onto Rice Street during rush hour. As a result, rush hour motorists seeking to turn left are forced into the surrounding residential neighborhood, creating significant traffic on residential streets. The intersection had the second highest number of traffic accidents in 2006 and the second highest amount of accidents over the last 3 years. The existing intersection experiences high east-west traffic (14,000 vehicles per day) and high north-south traffic flow (17,500 vehicles per day). There were 61 accidents within the last year at this intersection. The project has received 2009 Federal funds.

Phase Description	Financing Source	Priors	2008 Proposed	2009 Tentative	2010 Tentative	2011 Tentative	2012 Tentative	Total (not including priors)
Acq/Demolition/Reloc	Municipal State Aid	0	500	0	0	0	0	500
Construction/Rehab	Municipal State Aid	0	0	100	0	0	0	100
	Total Project Cost	0	500	100	0	0	0	600

Project: Pierce Butler East Extension (Phase I)

Location: Pierce Butler Route from Grotto to Phalen Blvd.

Log No.: SU-0701902

Activity No.:

Department: Public Works

Contact: Mike Klassen

District: 07

Description:

To provide funding for the purchase of necessary right of way and to design the extension of the Pierce Butler Route from Grotto (about two blocks west of Dale Street) to Phalen Boulevard at I-35E. The new road alignment would generally run south of and parallel to the Burlington Northern Santa Fe Railroad.

Justification:

Some important project advantages are:

- 1. This extension will complete a 7 ½ mile long east-west arterial/industrial corridor connecting University Avenue and Transfer Road to Maryland and Prosperity.
- 2. Improves regional access to existing industrial properties and provides access for new industrial development.
- 3. Removes truck traffic from other arterial streets with predominant residential land use.
- 4. Provide congestion relief for University, especially helpful when the Central Corridor LRT is constructed on University Avenue.
- 5. Expands the east-west pedestrian/bicycle facility from Saint Paul's East Side to the Midway Area.

This proposal was originally requested by Community District Council 7 for 2000/01 funds.

Phase Description	Financing Source	Priors	2008 Proposed	2009 Tentative	2010 Tentative	2011 Tentative	2012 Tentative	Total (not including priors)
Const-Plans/Spec's	Municipal State Aid	0	190	1,600	0	0	0	1,790
Acq/Demolition/Reloc	Municipal State Aid	0	1,712	1,400	0	0	0	3,112
Construction/Rehab	Federal Discretnry	0	0	0	7,200	0	0	7,200
	Total Project Cost	0	1,902	3,000	7,200	0	0	12,102
	Estimated Impact on Operating Budget			0.0	0.0	6.0	6.0	

Project: Selby Avenue Reconstruction (Phase III) - Kent to Arundel

Location: Selby Avenue from Kent to Arundel

Log No.: SU-0801899

Activity No.:

Department: Public Works

Contact: Mike Klassen

District: 08

Description:

Grade and pave existing older paved street with bituminous pavement. Other work includes: construct concrete curb and gutter, driveway aprons, outwalks, storm sewer system, pedestrian ramps, grade and sod boulevards, plant trees and install street lighting. This segment would be Phase III of the Selby Avenue improvements.

Justification:

Selby Avenue is an MSA route. The existing roadway is an older paved street and is in poor condition. This proposal would upgrade Selby to be similar to Phase I which was completed in 2003 and Phase II which was completed in 2006.

Phase Description	Financing Source	Priors	2008 Proposed	2009 Tentative	2010 Tentative	2011 Tentative	2012 Tentative	Total (not including priors)
Const-Plans/Spec's	Municipal State Aid	0	200	0	0	0	0	200
Construction/Rehab	Assessments	0	85	0	0	0	0	85
	Municipal State Aid	0	715	0	0	0	0	715
Public Improvements	Municipal State Aid	1,400	0	0	0	0	0	0
	Total Project Cost	1,400	1,000	0	0	0	0	1,000
	Estimated Impact on Oper	ating Budget	-3.4	-3.4	-3.4	-3.4	-3.4	

Project: Victoria Street Reconstruction-Maryland to Arlington

Location: Victoria Street from Maryland to Arlington

Log No.: SU-1001896

Activity No.:

Department: Public Works **Contact:** Dan Haak

District: 10

Description:

Grade and pave existing older paved street with bituminous pavement. Other work includes: construct concrete curb and gutter, driveway aprons, outwalks, storm sewer system, pedestrian ramps, grade and sod boulevards, plant trees and install street lighting.

Justification:

Victoria Street is an MSA route. The existing roadway is an oiled street and is in poor condition. This segment of Victoria is in RSVP area 56 (Wheelock/Grotto) which is not scheduled for reconstruction until 2014. We have received numerous complaints over the years requesting this segment be reconstructed earlier than 2014.

Phase Description	Financing Source	Priors	2008 Proposed	2009 Tentative	2010 Tentative	2011 Tentative	2012 Tentative	Total (not including priors)
Preliminary Design	Assessments	0	0	10	0	0	0	10
, ,	Municipal State Aid	0	0	42	0	0	0	42
Const-Plans/Spec's	Assessments	0	0	41	0	0	0	41
	Municipal State Aid	0	0	167	0	0	0	167
Construction/Rehab	Assessments	0	0	208	0	0	0	208
	Municipal State Aid	0	0	832	0	0	0	832
	Total Project Cost	0	0	1,300	0	0	0	1,300
Estimated Impact on Operating Budget			-5.0	-5.0	-5.0	-5.0	-5.0	

Project: Albert Street Bicycle Route Connection

Location: Albert Street between Minnehaha and Pierce Butler Route

Log No.: SU-1101763

Activity No.:

Department: Public Works

Contact: Brian Vitek

District:

11

Description:

Place "share-the-road" bicycle route signs on both sides of Albert Street between Minnehaha Ave. and Pierce Butler Route, and also on one block of Taylor Ave. between Albert Street and Hamline Ave. Install a curb cut at the cul-de-sac on Taylor Avenue adjacent to Hamline Avenue to allow bicyclists to cross to the Hamline/Pierce Butler intersection.

Justification:

A signed bicycle route already exists on Pascal Street going north from Marshall Avenue across I-94 across University Avenue and up to Minnehaha Avenue bicycle lanes. There is no route designation to continue the route north to the Pierce Butler Route bicycle lanes. Pascal Street does not go through to Pierce Butler Route. The parallel section of Albert Street proposed for this route has low traffic counts, light use of on-street parking, and only one stop sign, making it attractive for bicycle travel. A one block section of Taylor Avenue would be designated to direct bicyclists over to the intersection of Hamline Avenue and Pierce Butler where they can cross over Pierce Butler to access the bridge over the railroad tracks.

Phase Description	Financing Source	Priors	2008 Proposed	2009 Tentative	2010 Tentative	2011 Tentative	2012 Tentative	Total (not including priors)
Const-Plans/Spec's	Capital Imp. Bonds	0	1	0	0	0	0	1
Construction/Rehab	Capital Imp. Bonds	0	7	0	0	0	0	7
	Total Project Cost	0	8	0	0	0	0	8
Estimated Impact on Operating Budget			0.0	0.0	0.0	0.3	0.5	

Project: Raymond Avenue Traffic Calming

Location: Raymond Avenue between University Avenue and Como Avenue

Log No.: SU-1201849

Activity No.:

Department: Public Works

Contact: Brian Vitek

District: 12

Description:

This proposal requests funding for the implementation of traffic calming measures on Raymond Avenue in St. Anthony Park between Como and University. In 2006, the St. Anthony Park Community Council Raymond Avenue Task-Force was formed to address safety and livability challenges on Raymond Avenue. The Task Force's primary goal is to increase safety for children, pedestrians, and cyclists. The Task Force presented streetscape proposals incorporating traffic calming measures at a forum in August 2006, attended by over 50 residents and area business owners. Residents are troubled by vehicles routinely exceeding posted speed limits along the avenue's blind curves, threatening pedestrian safety and, in several instances, sliding from the roadway and damaging properties. These dangers are particularly evident where children cross for school or playground use. The neighborhood prides itself on its village identity in an urban setting, but neighbors and visitors are isolated from activities and amenitites because of safety concerns.

Justification:

St. Anthony Park has been grappling with serious traffic-related dangers on Raymond Avenue for the better part of a decade. Community feedback through the St. Anthony Park Community Council Raymond Avenue Task Force has focused attention on accommodating the growing and diverse demands of Raymond Avenue and using the Avenue to connect people to our community's identity and amenities. Community response has been overwhelmingly positive and we believe the city, county and our neighborhood can collaborate to create a vital and safe streetscape design for Raymond Avenue. Additionally, the current streetscape will not safely accommodate the pending pedestrian and vehicle demand that will accompany a proposed light rail station at Raymond and University. A redesign of the streetscape will also build the St. Anthony Park identity and create a comfortable avenue appropriate for the proximity of schools, shops, famillies, and all the diverse needs of the neighborhood.

Phase Description	Financing Source	Priors	2008 Proposed	2009 Tentative	2010 Tentative	2011 Tentative	2012 Tentative	Total (not including priors)
Construction/Rehab	Capital Imp. Bonds	0	0	180	0	0	0	180
Design	Capital Imp. Bonds	0	0	45	0	0	0	45
	Total Project Cost	0	0	225	0	0	0	225

Project: Edgcumbe Road Bridge No. L8804 Replacement

Location: Edgcumbe Road at Hamline Avenue

Log No.: SU-1501884

Activity No.:

Department: Public Works

Contact: Kevin Nelson

District: 15

Description:

Reconstruct Edgcumbe Road Bridge L8804, which crosses over a ravine near Hamline Avenue. The new bridge would provide adequate traffic lanes, bikeway and walkway facilities, lantern lighting and ornamental railings.

Justification:

This bridge is considered to be "structurally deficient" by the State of Minnesota. St. Paul has secured Federal Bridge Funding and State Bridge bonding. This project has been approved by the CIB Committee for design funding for 2007. We are now asking for the construction funding.

Phase Description	Financing Source	Priors	2008 Proposed	2009 Tentative	2010 Tentative	2011 Tentative	2012 Tentative	Total (not including priors)
Construction/Rehab	Capital Imp. Bonds	0	0	90	0	0	0	90
	Federal Discretnry	0	0	360	0	0	0	360
	State Grants	0	0	90	0	0	0	90
Inspection	Capital Imp. Bonds	0	0	20	0	0	0	20
Design	Capital Imp. Bonds	100	0	0	0	0	0	0
	Total Project Cost	100	0	560	0	0	0	560
	0.0	-3.0	-3.0	-3.0	-3.0			

Project: Wabasha Bridge Shortfall

Location: Wabasha Bridge over the Mississippi River.

Log No.: SU-1700785

Activity No.: 2R137

Department: Public Works

Contact: Paul Kurtz

District:

Description:

The shortfall in the City Capital Improvement Bonds for the Wabasha Street Bidge has been programmed at \$380,000 per year for a five year period from 2004 - 2008. 2008 will be the final year of payment and will only require \$225,000.

Justification:

It was decided that the shortfall in CIB funding be programmed over a 5 year period to reduce the impact on funding for other capital projects.

Phase Description	Financing Source	Priors	2008 Proposed	2009 Tentative	2010 Tentative	2011 Tentative	2012 Tentative	Total (not including priors)
Construction/Rehab	Capital Imp. Bonds	1,520	300	0	0	0	0	300
	Total Project Cost	1,520	300	0	0	0	0	300

Project: Kellogg Boulevard Bridge No. 92797 and 92798 Replacement

Location: Kellogg Boulevard from Market Street to Wabasha Street

Log No.: SU-1701880

Activity No.:

Department: Public Works

Contact: Kevin Nelson

District: 17

Description:

Reconstruct Kellogg Boulevard Bridges 92797 and 92798. The bridges are located on the east bound side of Kellogg between Wabasha and Market. Railing and lighting would be similar to the present in-place features.

Justification:

These bridges are considered to be "structurally deficient" by the State of Minnesota. The bridges should be replaced within 5 years. The bridges are eligible for Federal Bridge Funding. We will be applying for these funds this coming summer.

Phase Description	Financing Source	Priors	2008 Proposed	2009 Tentative	2010 Tentative	2011 Tentative	2012 Tentative	Total (not including priors)
Construction/Rehab	Capital Imp. Bonds	0	0	0	0	300	0	300
	Federal Discretnry	0	0	0	0	3,700	0	3,700
	Municipal State Aid	0	0	0	0	380	0	380
Inspection	Municipal State Aid	0	0	0	0	438	0	438
Design	Capital Imp. Bonds	0	40	0	0	0	0	40
	Municipal State Aid	0	0	0	657	0	0	657
	Total Project Cost	0	40	0	657	4,818	0	5,515
Estimated Impact on Operating Budget			0.0	0.0	0.0	-3.0	-3.0	

Project: Robert Street Stairway Replacement

Location: At the intersection of Second Street and Robert Street.

Log No.: SU-1701910

Activity No.:

Department: Public Works **Contact:** Kevin Nelson

District:

17

Description:

Reconstruct the deteriorated stairway that connects Robert Street and Second Street. The new stairway would provide low maintenance steps and handrails that meet current safety codes.

Justification:

The present stairway is used primarily by commuters and downtown residents. This stairway provides a direct pedestrian link from Second Street to Robert Street. The nearest link is several blocks away at Wabasha to the west or at Jackson to Kellogg to Robert to the east. The stairway is in poor condition and is presently closed. Maintenance is difficult because of the overall deteriorated concrete and steel. Public Works recommends that these stairs be reconstructed.

Phase Description	Financing Source	Priors	2008 Proposed	2009 Tentative	2010 Tentative	2011 Tentative	2012 Tentative	Total (not including priors)
Construction/Rehab	Capital Imp. Bonds	0	40	0	0	0	0	40
Inspection	Capital Imp. Bonds	5	0	0	0	0	0	0
Design	Capital Imp. Bonds	10	0	0	0	0	0	0
	Total Project Cost	15	40	0	0	0	0	40
	0.0	-2.0	-2.0	-2.0	-2.0			

Project: Midtown Greenway - Saint Paul Extension (Phases I & II)

Location: CP Railway from Western City limit to Hamline Avenue

Log No.: SU-5501874

Activity No.:

Department: Public Works

Contact: Brian Vitek

District:

12 13

Description:

This proposed project will construct an off-street bicycle/pedestrian trail along the north side of the Canadian Pacific Railway from the termination of the Minneapolis Midtown Greenway, at the western city limits of Saint Paul, to the Hamline Avenue/Ashland Avenue/Syndicate Street intersection in the east, where it will connect with the Ayd Mill Road Bicycle/Pedestrian Trail. This proposed extension is approximately 2.8 total miles of new off street trail (Phase I - 1.3 miles, Phase II - 1.5 miles), and will provide a mostly non-stop east-west connection along the Canadian Pacific Railway Corridor linking regional and local trail systems, downtown and area business districts, college and university campuses, and neighborhoods.

Justification:

Providing an extension to this Greenway spanning from the Minneapolis Project on the west end to the new Ayd Mill Trail on the east end will significantly expand the entire regional bikeway network. When completed, Phases I & II of the Greenway Extension in Saint Paul will provide a linked system that extends west through the cities of St. Louis Park, Hopkins, Minnetonka, Eden Prairie, Chanhassen, and Minneapolis (including two off-road bikeways to the downtown Minneapolis area). The project will also serve to provide on-street access to additional trails in Saint Paul and areas to the east of the City including: Minnehaha Avenue, and subsequently the proposed Lexington Parkway Bicycle Connection, thereby providing access to approximately ten miles of additional off-road trail within Como Park and extending to the Gateway Trail system and the Bruce Vento Regional Trail system. It will also extend access from the Ayd Mill Trail to the Mississippi River Road Trail and points further south and east.

Phase Description	Financing Source	Priors	2008 Proposed	2009 Tentative	2010 Tentative	2011 Tentative	2012 Tentative	Total (not including priors)
Const-Plans/Spec's	Capital Imp. Bonds	0	809	404	1,134	567	0	2,914
	Municipal State Aid	0	400	0	0	0	0	400
Construction/Rehab	Capital Imp. Bonds	0	0	809	0	1,134	0	1,943
	Federal Discretnry	0	0	3,234	0	4,536	0	7,770
	Total Project Cost	0	1,209	4,447	1,134	6,237	0	13,027
	Estimated Impact on Oper	ating Budget	0.0	0.0	36.5	36.5	73.0	

Project: Lexington Bikeway and Bridges

Location: Lexington Parkway from Minnehaha Avenue to Jessamine Street

Log No.: SU-5501877

Activity No.:

Department: Public Works **Contact:** Kevin Nelson

District: 06

07

10

Description:

Connect the proposed off road bikeway on Lexington Pkwy from Minnehaha to Jessamine. The off road path would be widened to appropriate standards, provide appropriate lighting and signage. The bridges, 7276 and 5583, would be widened to accommodate a 12 foot wide combined bike/pedestrian path.

Justification:

As a major connecting parkway to Como Regional Park, this portion of Lexington Parkway is inadequately lit. Additionally, the existing vehicle lanes are not wide enough to implement a "share the road" arrangement. The existing sidewalk/path is a shared path which is no longer considered to be suitable for St. Paul bikeways. A recently completed bicycle/pedestrian tunnel under the north set of railroad tracks has resulted in substantially more bike and pedestrian traffic for this portion of Lexington Parkway. This length connects districts 7 & 11 and portions of districts 6 & 10 to Como Park. There is a significant safety hazard for pedestrians, cyclists and vehicles due to the insufficiency of the present situation to accommodate the varied modes of traffic. Since many improvements have been made to Como Park over the last several years, there are many more people from these adjacent neighborhoods using this route (including parents with baby strollers), increasing hazardous conditions and the potential for accidents.

Phase Description	Financing Source	Priors	2008 Proposed	2009 Tentative	2010 Tentative	2011 Tentative	2012 Tentative	Total (not including priors)
Acq/Demolition/Reloc	Municipal State Aid	0	0	150	0	0	0	150
Construction/Rehab	Capital Imp. Bonds	0	0	0	250	0	0	250
	Federal Discretnry	0	0	0	1,070	0	0	1,070
	Municipal State Aid	0	0	0	250	0	0	250
Design	Capital Imp. Bonds	0	0	200	0	0	0	200
	Municipal State Aid	0	150	100	0	0	0	250
	Total Project Cost	0	150	450	1,570	0	0	2,170

Project: Kellogg Blvd & John Ireland Blvd - Turn Lanes and Bike Lanes

Location: John Ireland Boulevard from Kellogg Boulevard to Selby Avenue

Log No.: SU-5501881

Activity No.:

Department: Public Works **Contact:** Brian Vitek

District: 08

16

17

Description:

Widen John Ireland Boulevard by cutting left turn lanes into the median islands at the Kellogg Boulevard intersection. Reconstruct medians on Summit/John Ireland between Kellogg Boulevard and Selby Avenue. Add bike lane striping to connect bike lanes on Summit Avenue to bike lanes on John Ireland.

Justification:

The intersection of John Ireland Boulevard at Kellogg Boulevard is a busy intersection. The addition of the turn lanes is necessary to improve safety and decrease congestion at the intersection. The reconfiguration is also needed in order to install bike lanes on John Ireland Boulevard / Summit Avenue. This project will connect the Summit Avenue bike lanes to the Como Avenue bike lanes which will close a key gap in Saint Paul's Bike Lane System.

Phase Description	Financing Source	Priors	2008 Proposed	2009 Tentative	2010 Tentative	2011 Tentative	2012 Tentative	Total (not including priors)			
Const-Plans/Spec's	Municipal State Aid	0	0	62	0	0	0	62			
Construction/Rehab	Municipal State Aid	0	0	248	0	0	0	248			
	Total Project Cost	0	0	310	0	0	0	310			
	0.0	0.0	0.2	0.2	0.4						

Project: Ayd Mill Road Ramp from I-35E

Location: I-35E north bound exit ramp between West 7th Street and Jefferson

Log No.: SU-5501893

Activity No.:

Department: Public Works

Contact: Mike Klassen

District: 09

15

Description:

Reconstruct the north bound I-35E exit ramp to Ayd Mill Road. The ramp will be reconstructed to be combined with the north bound I-35E exit ramp to Randolph Avenue as originally indicated in the I35E Environmental Impact Study (EIS). This work would be included with the planned mill and overlay work by Mn/DOT to reduce project cost and minimize traffic disruption.

Justification:

Combining the Randolph Avenue and Ayd Mill Road north bound exit ramps from I-35E will improve safety and traffic flow on I-35E and onto Ayd Mill Road.

Phase Description	Financing Source	Priors	2008 Proposed	2009 Tentative	2010 Tentative	2011 Tentative	2012 Tentative	Total (not including priors)
Construction/Rehab	Municipal State Aid	0	150	0	0	0	0	150
	Total Project Cost	0	150	0	0	0	0	150

Project: Snelling Avenue Green Street Planning

Location: Snelling Avenue from I-94 to Pierce Butler Route

Log No.: SU-5501942

Activity No.:

Department: Public Works

Contact: Mike Klassen

District:

11 13

Description:

The Snelling Avenue Green Streets Initiative is an effort to plan for a different future for Snelling Avenue. This future will balance all of the street's state, regional, city, and neighborhood roles while serving as a model for sustainability, calming traffic, enhancing pedestrian safety, creating a sense of place, and improving the local economy. This Initiative will combine the best of community planning, cutting-edge transportation and city-building strategies, and the real transportation needs for the street. The Green Streets Initiative will involve Public Works staff, State Transportation staff, community residents, neighborhood businesses, Saint Paul on the Mississippi Design Center and U-Plan staff, and national transportation and sustainability experts. Together we will plan for streetscape and landscaping elements that can calm traffic; reduce storm water runoff; increase pedestrian safety; encourage local business viability; and create a walkable, livable neighborhood.

Justification:

Snelling Avenue serves many functions: it is a state highway, major commuter thoroughfare, important regional connector, neighborhood main street, and route to school for thousands of students. In addition, the intersection of Snelling and University Avenue is the busiest in the state and the site of a proposed light rail station. Traffic congestion, high speeds, and the prevalence of many students (from elementary to graduate school) often combine to make the street an unsafe, unattractive, and polluting presence in the community and city. The result is a high speed road that divides neighborhoods in half, prevents students from reaching parks and homes blocks away, deters positive economic activity, and discourages pedestrians from walking to the proposed light rail station. This Initiative seeks to address these concerns by creating a street that will promote economic activity, be safe for pedestrians and students, and lead riders to the light rail line.

Phase Description	Financing Source	Priors	2008 Proposed	2009 Tentative	2010 Tentative	2011 Tentative	2012 Tentative	Total (not including priors)
Preliminary Design	Municipal State Aid	0	45	0	0	0	0	45
	Total Project Cost	0	45	0	0	0	0	45

Project: Residential Street Vitality Paving Program

Location: Citywide

Log No.: SU-6600816

Activity No.: 2T561

Department: Public Works **Contact:** Dan Haak

District: Citywide

Description:

Grade and pave existing oiled and older paved residential streets with new bituminous pavement. Other work to be done includes the construction of concrete curbs and gutters, driveway aprons, outwalks, handicapped pedestrian ramps, grade and sod boulevards, plant trees and install street lighting. This program also includes installation of street lighting on newer paved residential streets that currently do not have any street lighting.

Justification:

The Residential Street Vitality Program (RSVP) is a continuation of the street paving and street lighting work completed in conjunction with the 10 year Combined Sewer Separation Program. The City Council has approved a resolution supporting continuance of construction of paving and lighting on oiled and older paved residential streets. The RSVP program started in 1996 and is planned to be completed by 2018.

Phase Description	Financing Source	Priors	2008 Proposed	2009 Tentative	2010 Tentative	2011 Tentative	2012 Tentative	Total (not including priors)
Preliminary Design	Street Imprv. Bonds	561	310	310	310	310	310	1,550
Construction/Rehab	Capital Imp. Bonds	74,464	0	0	0	0	0	0
	Street Imprv. Bonds	17,474	9,537	9,537	9,537	9,537	9,537	47,685
Design	Street Imprv. Bonds	3,079	1,645	1,645	1,645	1,645	1,645	8,225
	11,492	11,492	11,492	11,492	11,492	57,460		
	0.0	0.0	0.0	0.0	0.0			

Project: Local Street, Alley, Sewer & Lighting Improvements

Location: Citywide

Log No.: SU-6600817

Activity No.: 2T307

Department: Public Works

Contact: Dan Haak

District: Citywide

Description:

Construct streets, alleys storm and sanitary sewers, and street lighting when petitioned by abutting property owners. These projects are typically 100% assessed subject to long side subsidy as outlined in the City's Assessment Policy.

Justification:

Provide line item in budget for assessment funds and PIA funds (long side subsidy) for these petitioned projects.

Phase Description	Financing Source	Priors	2008 Proposed	2009 Tentative	2010 Tentative	2011 Tentative	2012 Tentative	Total (not including priors)
Construction/Rehab	Assessments	1,720	250	250	250	250	250	1,250
	Public Improv. Aid	520	0	0	0	0	0	0
	Street Imprv. Bonds	326	163	163	163	163	163	815
Design	Assessments	780	130	130	130	130	130	650
	Total Project Cost	3,346	543	543	543	543	543	2,715

Project: Municipal State Aid Contingency

Location: Citywide

Log No.: SU-6600818

Activity No.: 2T067

Department: Public Works

Contact: Paul Kurtz

District: Citywide

Description:

To provide a funding source for Municipal State Aid (MSA) projects which, through unforeseen circumstances, exceed predicted costs. Also, to provide a funding source for the City's share of MnDOT projects that involve City facilities.

Justification:

A funding source is needed for unforeseen MSA project costs created by the situation of predicting a project's scope and cost one to two years before design. The design process often reveals the need for more extensive work than was originally planned, and inflation rates for construction work that are extremely difficult to predict.

Phase Description	Financing Source	Priors	2008 Proposed	2009 Tentative	2010 Tentative	2011 Tentative	2012 Tentative	Total (not including priors)
Construction/Rehab	Municipal State Aid	758	225	225	225	225	225	1,125
Design	Municipal State Aid	213	75	75	75	75	75	375
	Total Project Cost	971	300	300	300	300	300	1,500

Project: Major Sewer Repair Program

Location: Citywide

Log No.: SU-6600819

Activity No.: 2T931

Department: Public Works

Contact: Joe Mueller

District: Citywide

Description:

This is an annual program to repair, replace or rehabilitate major defects in the Saint Paul Sewer System. These projects are not part of the planned sewer rehabilitation program. They are normally related to some unanticipated problem and are generally beyond the equipment and time capabilities of Public Works Sewer Maintenance.

Justification:

Major sewer repairs as required to replace or rehabilitate the older sewers in the City before collapse and serious interruption of sewer service occurs.

Phase Description	Financing Source	Priors	2008 Proposed	2009 Tentative	2010 Tentative	2011 Tentative	2012 Tentative	Total (not including priors)
Construction/Rehab	Sanitary Sewer Fees	3,000	1,569	1,615	1,664	0	0	4,848
Design	Sanitary Sewer Fees	751	392	404	416	0	0	1,212
	Total Project Cost	3,751	1,961	2,019	2,080	0	0	6,060

Project: Sewer System Rehabilitation Program

Location: Citywide

Log No.: SU-6600820

Activity No.: 2T941

Department: Public Works

Contact: Joe Mueller

District: Citywide

Description:

Continue a long term, systematic program which identifies and prioritizes maintenance, repair, rehabilitation and replacement needs within the City's Sewer System.

Justification:

The City of Saint Paul's sewer system consists of more than 1,250 miles of sewer and has a value of approximately 1 billion dollars. Much of the sewer system, especially the sanitary sewer system, is old and aging with some of it over 100 years old. We have evaluated the sewer system, determined and prioritized needs and implemented a program to address those needs to keep the sewer system functioning.

Phase Description	Financing Source	Priors	2008 Proposed	2009 Tentative	2010 Tentative	2011 Tentative	2012 Tentative	Total (not including priors)
Construction/Rehab	Sewer Revenue Bonds	10,908	5,618	5,730	5,845	0	0	17,193
Design	Sewer Revenue Bonds	1,636	843	860	877	0	0	2,580
	Total Project Cost	12,544	6,461	6,590	6,722	0	0	19,773

Project: Sidewalk Reconstruction Program

Location: Citywide

Log No.: SU-6600821

Activity No.: 2T760

Department: Public Works Contact: Larry Lueth

District: Citywide

Description:

locations are prioritized so as to correct most severe areas first.

Justification:

Reconstruct hazardous and deteriorating sidewalks throughout the City. The work The City's sidewalk infrastructure is aging. Much of the walk is in excess of 40 years old. That older walk deteriorates and results in unsafe and unsightly situations. On occasion, those unsafe situations result in falls and injury to pedestrians. The Public Works Department is responsible to provide safe sidewalks, thus the City may be found liable for injuries resulting form unsafe walks. The program is absolutely necessary to maintain a competent, well-maintained and safe sidewalk system in the City of Saint Paul.

Phase Description	Financing Source	Priors	2008 Proposed	2009 Tentative	2010 Tentative	2011 Tentative	2012 Tentative	Total (not including priors)
Preliminary Design	Capital Imp. Bonds	255	0	0	0	0	0	0
	Public Improv. Aid	412	0	0	0	0	0	0
	ROW Fund 225	202	0	0	0	0	0	0
	Street Imprv. Bonds	148	121	121	121	121	121	605
Construction/Rehab	Assessments	1,592	115	115	115	115	115	575
	Public Improv. Aid	1,476	0	0	0	0	0	0
	ROW Fund 225	870	0	0	0	0	0	0
	Street Imprv. Bonds	529	433	433	433	433	433	2,165
Design	Capital Imp. Bonds	256	0	0	0	0	0	0
	Public Improv. Aid	412	0	0	0	0	0	0
	ROW Fund 225	203	0	0	0	0	0	0
	Street Imprv. Bonds	148	121	121	121	121	121	605
Total Project Cost		6,503	790	790	790	790	790	3,950

Project: Stormwater Quality Improvements Program

Location: Citywide

Log No.: SU-6600823

Activity No.: 2T650

Department: Public Works **Contact:** Mike Kassan

District: Citywide

Description:

Upgrade stormwater ponds for improved water quality and construct other storm water improvements directed by Federal and State Stormwater Discharge Permit.

The Public Works Sewer Utility owns twenty-two stormwater ponds. Most of the ponds were built to provide temporary storage of stormwater. As a result, the ponds are dry most of the time.

This proposal is requesting spending authority to alter some or all of these ponds. By doing so, the ponds will be able to treat the stormwater and will also be more attractive.

Justification:

Federal and State Stormwater Discharge Permits require the City of Saint Paul to provide a variety of stormwater quality improvements including retrofitting stormwater detention

Phase Description	Financing Source	Priors	2008 Proposed	2009 Tentative	2010 Tentative	2011 Tentative	2012 Tentative	Total (not including priors)
Construction/Rehab	Sanitary Sewer Fees	750	375	375	375	0	0	1,125
Design	Sanitary Sewer Fees	250	125	125	125	0	0	375
	Total Project Cost	1,000	500	500	500	0	0	1,500

Project: Signal Enhancements/Traffic Channelization Program

Location: Citywide

Log No.: SU-6600824

Activity No.: 2T808

Department: Public Works

Contact: Brian Vitek

District: Citywide

Description:

Minor revisions to traffic signal systems that improve traffic flow and/or bring signal systems in conformance with current design standards (i.e. add left turn arrows, install overhead indications, install larger indications etc.).

Minor changes to roadway geometrics or striping to improve pedestrian safety and/or vehicle flow (i.e. add exclusive left turn lanes, add crosswalks, add signing as appropriate etc.).

Justification:

Some of the older signal installations do not comply with current design standards as outlined in the Manual on Uniform Traffic Control Devices. Some intersections require signal and/or channelization revisions due to changing traffic patterns. Others may require enhancements to resolve an identified accident history. Funding this program will allow Public Works to be responsive to minor safety problems that are identified throughout the course of the year.

Phase Description	Financing Source	Priors	2008 Proposed	2009 Tentative	2010 Tentative	2011 Tentative	2012 Tentative	Total (not including priors)
Construction/Rehab	Capital Imp. Bonds	500	100	100	100	100	100	500
	Total Project Cost	500	100	100	100	100	100	500

Project: Signal Installation Program

Location: Citywide

Log No.: SU-6600825

Activity No.: 2T833

Department: Public Works **Contact:** Brian Vitek

District: Citywide

Description:

To administer, design and construct new traffic signal installations when warranted or substantially revise an in-place traffic signal system if necessary.

Justification:

City funds are needed to install traffic signals at intersections where traffic signal control is warranted. This program also provides a source of funding for the City's share of signals that are installed or reconstructed by the State or County. These are signal installations that were not known or anticipated at the time of CIB project submission. Funding of traffic signals is computed based upon the designation of approach legs to the intersection. Funding this program will allow the City to be responsive when the need for signalization at an intersection is identified and warranted.

Phase Description	Financing Source	Priors	2008 Proposed	2009 Tentative	2010 Tentative	2011 Tentative	2012 Tentative	Total (not including priors)
Construction/Rehab	Capital Imp. Bonds	222	37	37	37	37	37	185
	Municipal State Aid	510	85	85	85	85	85	425
Design	Capital Imp. Bonds	48	8	8	8	8	8	40
	Municipal State Aid	120	20	20	20	20	20	100
Total Project Cost 900			150	150	150	150	150	750
	4.0	4.0	0.0	0.0	0.0			

Project: Traffic Calming Program

Location: Citywide

Log No.: SU-6600827

Activity No.: 2T846

Department: Public Works

Contact: Brian Vitek

District: Citywide

Description:

There is a wide variety of neighborhood traffic calming techniques. A few examples are: street narrowing, chokers (bump outs) diverters, traffic circles, street closures, signing, pavement markings, median islands, dynamic speed limit display signs, etc. These techniques must be tailored for a particular problem.

Justification:

Traffic calming is a major concern in neighborhoods throughout the City. Once possible alternatives are chosen it may be beneficial to conduct a test prior to permanent installation. Numerous neighborhood traffic calming projects have been funded from this program. District Councils and neighborhood groups have been very appreciative of the safety and quality of life improvements this program has provided.

Phase Description	Financing Source	Priors	2008 Proposed	2009 Tentative	2010 Tentative	2011 Tentative	2012 Tentative	Total (not including priors)
Construction/Rehab	Capital Imp. Bonds	265	50	50	50	50	50	250
	Total Project Cost	265	50	50	50	50	50	250

Project: Pedestrian Traffic Safety Program

Location: Citywide

Log No.: SU-6600828 **Activity No.:** 2T782

Department: Public Works

Contact: Brian Vitek

District: Citywide

Description:

Install pedestrian signal indications at existing signalized intersections to meet current design standards. Install pedestrian countdown timers, audible pedestrian signals for the visually impaired, striped crosswalks, handicap pedestrian ramps, and other safety devices.

Justification:

Pedestrian safety is a major concern throughout the City of St. Paul. This program allows for the installation of a variety of pedestrian safety measures and allows Public Works to be responsive to problems that are identified throughout the course of a year. Some of the older signal installations are not equipped with pedestrian indications or have pedestrian indications that do not comply with current design standards as outlined in the Minnesota Manual of Uniform Traffic Control Devices (MMUTCD). Funding this program will allow Public Works to upgrade deficient signalized intersections and to continue testing of newer technologies.

Phase Description	Financing Source	Priors	2008 Proposed	2009 Tentative	2010 Tentative	2011 Tentative	2012 Tentative	Total (not including priors)
Construction/Rehab	Capital Imp. Bonds	240	40	40	40	40	40	200
Design	Capital Imp. Bonds	60	10	10	10	10	10	50
	Total Project Cost	300	50	50	50	50	50	250

Project: Railroad Crossing Safety Improvements

Location: Citywide at-grade Railroad Crossings

Log No.: SU-6601164 **Activity No.**: 2T584

Department: Public Works

Contact: Monica Beeman

District: Citywide

Description:

Annual program for safety and surface improvements at approximately 40 at grade railroad crossings throughout the City. The program would include improvements of warning signals and gate arms at crossings with collector and arterial streets, and improve surfacing where needed. The goal is to improve safety at railroad crossings and to give a better riding surface.

Justification:

Improvements and signing necessary to comply with Federal Railroad Administration "Quiet Zone" will be completed in 2005. There is still an ongoing need to fund City share of Railroad Crossing Improvements. Mn/DOT has a railroad crossing safety improvement program. Under the Mn/DOT program, local government agencies are required to pay 10% of the total cost of the project. This City program is intended to provide the matching funds for projects constructed under the Mn/DOT program. A number of crossings in the City are planned to be improved under this program.

In addition, in the 1980's the City improved the surface of a number of crossings with rubber crossing materials. Some of these crossings have reached the end of their useful life and need to be replaced. This program would provide the City share of funding for crossing surface replacement/improvements.

Phase Description	Financing Source	Priors	2008 Proposed	2009 Tentative	2010 Tentative	2011 Tentative	2012 Tentative	Total (not including priors)
Construction/Rehab	Capital Imp. Bonds	20	10	10	10	10	10	50
	Municipal State Aid	380	40	40	40	40	40	200
	Total Project Cost	400	50	50	50	50	50	250

Project: Real Estate Division Design Services

Location: Citywide

Log No.: SU-6601277

Activity No.: 2T103

Department: Public Works

Contact: Dave Nelson

District: Citywide

Description:

Public Works' Real Estate Division provides staff time and expertise to other city departments that prepare capital maintenance and CIB proposals. These departments do not compensate the division for proposals, only for projects that are eventually funded.

Justification:

Public Improvement Aid will cover the Division's costs of professional services provided to other city departments.

Phase Description	Financing Source	Priors	2008 Proposed	2009 Tentative	2010 Tentative	2011 Tentative	2012 Tentative	Total (not including priors)
Preliminary Design	Public Improv. Aid	90	30	30	30	30	30	150
	Total Project Cost	90	30	30	30	30	30	150

Project: Citywide Lighting Improvements Program

Location: Citywide

Log No.: SU-6601878

Activity No.:

Department: Public Works

Contact: Brian Vitek

District: Citywide

Description:

Installation and/or adjustments to Citywide street lighting as necessary, and in compliance with lighting policy.

Justification:

This program allows for the installation of wood pole type lighting in areas with poor lighting at the justified request of the residents/businesses, or as determined necessary for safety reasons by the department. The program also allows changes or alterations to be made to existing lighting systems as situations warrant. This program provides the total funding available for responding to requests for new lighting that can be constructed without assessment.

Phase Description	Financing Source	Priors	2008 Proposed	2009 Tentative	2010 Tentative	2011 Tentative	2012 Tentative	Total (not including priors)
Ann'l Program - CR Capital Imp. Bonds		0	25	25	25	25	25	125
	Total Project Cost	0	25	25	25	25	25	125
	Estimated Impact on Oper	0.0	1.0	1.0	1.0	1.0		

Project: Bicycle Facilities Program

Location: Citywide

Log No.: SU-6601891

Activity No.:

Department: Public Works

Contact: Brian Vitek

District: Citywide

Description:

Establish an annual program to recognize and encourage bicycling as a viable transportation mode, and to construct bicycle facilities to further enhance bike usage. Funding will be used to install bike lanes, pavement markings and signs, and install bicycle racks in sidewalk areas.

Justification:

Congestion due to high automobile use in the Twin Cities is worsening every day. By encouraging bike use and improving the bike facilities existing in the City of St. Paul, we will be helping to mitigate that congestion. In addition, bike commuting will free up parking spaces; improve rider's health; conserve our energy resources; and improve the City's livability. Quality facilities, which can be used for recreational riding in addition to transportation, are very popular amenities for urban areas such as Saint Paul.

Phase Description Financing Source		Priors	2008 Proposed	2009 Tentative	2010 Tentative	2011 Tentative	2012 Tentative	Total (not including priors)
Ann'l Program - CPS	Capital Imp. Bonds	0	6	6	6	6	6	30
Ann'l Program - CR	Capital Imp. Bonds	0	24	24	24	24	24	120
	Total Project Cost	0	30	30	30	30	30	150
	0.0	0.0	1.0	1.0	1.0			

Project: Safe Routes to School Program

Location: Citywide

Log No.: SU-6601906

Activity No.:

Department: Public Works **Contact:** Brian Vitek

District: Citywide

Description:

The City of St. Paul will be submitting a Grant Application to the State of Minnesota for new Federal "Safe Routes to School" funding program. The intent of the grant is to enable and encourage children to walk and bicycle to school, to make bicycling and walking to school a safer and more appealing transportation alternative for a healthy more active lifestyle at an early age, and to help plan, develop and implement projects and activities that improve safety and reduce traffic, fuel consumption, and improve air pollution near schools.

Justification:

St. Paul District 625 is the second largest school district in the State with approximately seventy-six elementary schools representing over 24,000 elementary age children. Funding would be used to review, and continually evaluate the critical routes and crossing points for area schools and install appropriate traffic control devices; such as, marked crosswalks, additional signing, parking prohibitions, and traffic calming improvements. Along with the engineering solutions the program would include an educational component to create brochures, handouts and other educational materials such as safe routes to school maps, safe crossing practices, good driver habits around schools, student patrol procedures, or parking do's and don'ts. The program would also have an encouragement component to promote safe walking and biking with students. Encouragement methods might include school lesson plans geared toward safety, walking school bus type activities or bicycle rodeos that create inactive participation by students, parents, and neighborhood residents walking and bicycling to school.

Phase Description Financing Source		Priors	2008 Proposed	2009 Tentative	2010 Tentative	2011 Tentative	2012 Tentative	Total (not including priors)
Ann'l Program - CPS	Capital Imp. Bonds	0	7	10	10	10	10	47
Const-Plans/Spec's	Federal Discretnry	0	35	0	35	0	0	70
Ann'l Program - CR	Capital Imp. Bonds	0	30	40	40	40	40	190
Construction/Rehab	Federal Discretnry	0	140	0	140	0	0	280
	212	50	225	50	50	587		
	0.0	1.0	1.0	1.0	1.0			

Project: Vacant & Hazardous Building Demolition

Location: Citywide

Log No.: RE-6600840

Activity No.:

Department: Safety and Inspections

Contact: Connie Sandberg

District: Citywide

Description:

This is a city-wide, multi-year program which provides resources to clear buildings which are considered nuisance properties, and/or pose a threat to public health and safety. Properties must have been 1) vacant for at least one year, 2) vacant and unfit for rehabilitation for at least 90 days, and are typically identified on the City's Vacant Building List. The Program is administered by the City's Code Enforcement personnel in the Department of Safety and Inspections.

Justification:

Vacant buildingd pose a serious concern for a number of reasons. Typically, vacant buildings are not maintained in the same manner as occupied structures and fall into disrepair. Nuisance concerns, including threats to public health and safety, may also exist. Surrounding properties often feel the varied and multiple negative effects of vacant residential and commercial properties.

Phase Description	Financing Source	Priors	2008 Proposed	2009 Tentative	2010 Tentative	2011 Tentative	2012 Tentative	Total (not including priors)
Demolition	Comm Dev. Block Grnt	1,454	500	500	0	0	0	1,000
	Total Project Cost	1,454	500	500	0	0	0	1,000



CIB COMMITTEE REPORT



CITY OF SAINT PAUL LONG-RANGE CAPITAL IMPROVEMENT BUDGET COMMITTEE

OFFICE OF FINANCIAL SERVICES

700 City Hall, Saint Paul, Minnesota 55102 651-266-8800

Christopher Coleman Mayor

June 29, 2007

TO: The Honorable Christopher Coleman and Members of the Saint Paul City Council

FROM: Gary Unger, Chair

REPORT FORTY-TWO OF THE SAINT PAUL LONG-RANGE CAPITAL IMPROVEMENT BUDGET COMMITTEE

The Saint Paul Long-Range Capital Improvement Budget Committee hereby transmits its recommendations for the 2008-2009 Capital Improvement Budgets. We recommend a 2008 Capital Improvement Budget of \$50,071,000 and 2009 budget of \$51,008,000. Capital Improvement Bonds for 2008 and 2009 are \$10,029,000 and \$11,000,000, respectively. Both years assume \$6 million of Municipal State Aid, and \$6.2 million of Community Development Block Grant financing.

Our recommendations continue the popular Residential Street Vitality Paving Program and support various projects that have a public safety impact. We recommend funding a number of community development corporations and city programs that help revitalize our neighborhoods and commercial corridors supporting the Invest St. Paul Initiative. We propose several street projects that will improve the safety of intersections, the appearance of commercial corridors, and livability of neighborhoods. We were surprised to see a request for additional funding in 2009 for the Jimmy Lee/Oxford Pool Redevelopment Project. The committee believed this project was fully funded in the last process which provided funding through 2008. Recognizing the importance in completing this project, our recommendation does include funding the additional request for 2009 with the expectation that this will be the final request for CIB funding.

Our recommendations are based largely on the priorities of the three task forces: Community Facilities, Residential and Economic Development, and Streets and Utilities. We recommended as many of the high-ranking projects as possible within available resources. It is especially challenging when so many of the capital projects require a significant portion of the available resources, but our recommendation does include a number of smaller, high-impact neighborhood projects.

This year we were presented with a number of challenges late in the process. The revision and scope of major proposals, uncertainty of CDBG eligibility on the Trillium Site proposal and the reduced amount of available CIB funds to name a few. Even with these additional challenges, we are confident that our recommendations meet the needs and provides a benefit to our City as a whole.

The Committee would like to thank the many volunteers who served countless hours on the three citizen task forces. They have brought experience, insight, and commitment to this process. Their concern for improving Saint Paul was very evident in their thoughtful recommendations. We also would like to express our gratitude to the members of district councils, the many civic organizations, and the City staff for their active participation throughout the process.

As always, the Committee appreciates your support of our efforts. It is a pleasure to serve our City in this capacity.

SAINT PAUL LONG-RANGE CAPITAL IMPROVEMENT BUDGET COMMITTEE MEMBERS

Gary Unger, Chair Eric Mitchell, II
Jason Barnett Gene Olson
Monica Bryand Mary Petrie
J. Frank Caulfield Paul Savage
Larry Dandrea Patrick Sellner
John Dunkley Michael Steward

Peter Eigenfeld Remi Stone, Vice Chair Floyd Jaehnert D'Ann Uraniak Lesch

Deb Jessen Gloria Zaiger



APPENDICES

2008 CIB Project Proposals: Appendix A

CF-0701786 West Minnehaha Play Area

Shading reflects changes from previous stage in the process (Dollars in thousands) All Project **CIB Committee** Mayor's Log No. Proposal Title Score TF Fin Submissions Recommendations Proposed Tentative Tentative Rank Code Total Priors CF-0101766 Community Plaza for District 1 33 CIB 57.76 CF-0101814 Henry Park Site Work & Building Demolition 60.25 28 CIB CF-0101829 Materials Management Garage Addition 41.61 52 CIB CF-0101830 Materials Management Interior Renovation 47.20 44 CIB CF-0201768 Hamline Hague Tot Lot/Sitework 70.19 7 CIB CF-0201772 Harriet Island Regional Park TEA 21 Match 9 CIB CF-0201804 Furness Linear Park Extension and Improvements 62.73 4 CIB CF-0201848 Prosperity Heights Recreation Center 58.39 31 CIB CF-0301323 Bluff Park, Phase 2 37 CDBG 54.04 2 CDBG CF-0301743 Baker Play Area 74.53 CF-0301764 Castillo Park Redevelopment 46.58 45 CDBG n CF-0401785 Bruce Vento Nature Sanctuary Stair Connection 74.53 3 CIB CF-0401914 Safety and Inspections Facility 67.08 18 PSB 1,000 9,800 CF-0501475 Duluth and Case Recreation Center and Hub Library 47.83 41 CDBG 2,218 8,642 CF-0501742 Arlington Recreation / Merrick Community Center 21 CDBG 63.35 CIB 1,651 CF-0501755 Phalen Park Historic Arch Bridge Restoration (No. L8560) 67.70 14 CIB 1,593 CF-0501863 Griffin Building Parking Ramp 39.13 54 CIB 2.375 CF-0501864 Griffin Bldg 5th Floor Buildout 56 CIB 35.40 57 CIB CF-0501865 East District Buildout 34.78 CF-0601010 Trillium Site Development 67.70 17 CDBG 1.178 CIB 1.178 1.483 OTHER 1.000 4.633 CF-0701783 Scheffer Recreation Center Reconstruction 63.35 22 CDBG 4,000

69.57

12 CDBG

2008 CIB Project Proposals: Appendix A

Submitted (in 2007 process), Recommended, Proposed

All Project **CIB Committee** Mayor's Log No. Proposal Title Score TF Fin Recommendations Submissions Proposed Tentative Tentative Rank Code Total Priors CF-0800746 Jimmy Lee Recreation Center/Oxford Pool Redevelopment 30 CIB 1,937 59.01 1,664 1,937 1,664 13,996 LTLF 3.601 3.601 CF-0801774 Holly Tot Lot 8 CDBG 72.67 CF-0901778 Palace Recreation Center Renovation/Addition 73.29 6 CIB CF-0901784 St. Clair Play Area 71.43 10 CDBG CF-0901827 New West 7th Branch Library 62.73 25 CIB 1.000 1.000 **OTHER** 62.73 26 CIB CF-0901831 Fire Station 1 and 10 and HQ 2.000 8.000 **PSB** 10,000 10,000 CF-1001754 St. Paul Police Department Mounted Patrol-City Facility 43 CIB 11 CIB CF-1001757 Como Park Aquatic Facility 1,938 2,282 1,938 2,282 71.43 4,220 36 CIB CF-1001769 Como Woodland Outdoor Classroom 54.66 CF-1101329 Dickerman Park Redevelopment 53.42 38 CDBG Λ PVT **STARB** n Λ CF-1101770 Hancock Play Area 65.22 13 CDBG CIB CF-1101805 Hamline Park Building - Stone-Block Facade Stabilization Pro 15 CDBG 47 CIB CF-1201871 Communications Systems & Maint Building 45.34 48 CIB CF-1301919 Merriam Park Rec Center Addition 45.34 1,562 CF-1501425 Highland Park Picnic Pavilion Renovation 65.22 20 CIB 1,668 CF-1501723 Highland Pool and Bath House Renovation, Phase 2 23 CIB 1,190 63.35 1,137 1,137 1,927 CF-1501749 Homecroft Recreation Center 44.10 49 CIB 2.027 CF-1501828 Highland Park Library Renovation 50.31 40 CIB 1,000 OTHER 1,000 CF-1501845 South West Office Garage & Building Updates 42.24 51 CIB

2008 CIB Project Proposals: Appendix A

Submitted (in 2007 process), Recommended, Proposed

All Project **CIB Committee** Mayor's Log No. Proposal Title Score TF Fin Submissions Recommendations Proposed Tentative Tentative Rank Code Total Priors CF-1701823 City Property Inventory 29 CIB 59.63 CF-1701824 City Hall Conference Room Media Upgrade 45.96 46 CIB CF-1701842 Downtown Skyway Project 65.84 32 CIB CF-1701862 Police Annex Buildout 34.78 58 CIB CF-1701962 Fitzgerald Park 56.52 35 CIB CF-5501050 Phalen Arcade Park 80.75 1 CIB CF-5501745 Blooming Saint Paul / Infrastructure Aesthetics 57.76 34 CIB CF-5501776 National Great River Park Master Plan 73.91 5 CIB 16 CIB CF-5501844 Central District Patrol Station 65.84 CIB 1,060 CF-6600692 Bond Sale Costs **PSB STRBD** CIB CF-6600693 CIB Contingency 1,052 1,250 CF-6600833 Outdoor Court Restoration Program CIB 1,255 CF-6600834 Pks & Rec Grant Prep/Preliminary Design Investigations-Add CIB PIA CF-6600835 Citywide Tree Planting Program CIB 1,750 CIB 1,500 1,668 1,832 6,819 1,668 1,832 1,500 CF-6600836 Citywide Long-Term Capital Maintenance Program 1,500 1,500 1,500 8,000 CF-6600839 City Sales Tax STAX 15,600 15,600 67,527 15,600 15,600 31,200 STIE 4,187 1,340 STLN 6,667 1,954 STPY 4,664 CF-6600869 Transfers to Debt Service Fund **CIBPY** INT 5.125 3.500 CF-6601054 Children's Outdoor Play Area Improvements CIB 1.250 CF-6601702 Sustainability and Environmental Facility Upgrades 63.35 24 CIB

2008 CIB Project Proposals: Appendix A

Shading reflects changes from previous stage in the process (Dollars in thousands) All Project **CIB Committee** Mayor's Log No. Proposal Title Score TF Fin Submissions Recommendations Proposed Tentative Tentative Rank Code Total Priors CIB CF-6601722 Asphalt Restoration and Replacement Program 1,250 CF-6601760 Security Cameras for Surveillance 21.74 59 CIB CF-6601762 Facility Renovation Program 62.11 27 CIB CF-6601767 Park System Grant Match Fund 57.76 19 CIB CF-6601787 Citywide Capital Maintenance Program Addition CIB CF-6601822 City Data Network Upgrade 39 CIB CF-6601825 Centralized File and Email Archive 36.02 55 CIB CF-6601826 Fiber Network to City Buildings 42.86 50 CIB 2,300 2,300 42 CIB CF-6601843 Canine Parking Lot & Handicap Access 47.20 CF-6601870 Defensive Tactics Facility 53 CIB 39.13 RE-0301855 Riverview Commercial Club Site Reconstruction 61.49 7 CDBG n Λ RE-0301918 Housing Rehab Loans-Health and Safety 73.91 6 CDBG RE-0501847 Payne-Phalen Value Gap Fund 74.53 5 CDBG RE-0501851 Revolving Interim Construction Housing Financing Fund 11 CDBG RE-0601854 Rice Street Business Investment Fund 14 CDBG n 65.84 RE-0701802 Frogtown Facelift Rehab Loan Program 10 CDBG 72.05 RE-0701803 Frogtown Flexible Fund for Housing Development 70.81 4 CDBG RE-0701853 Rice Street Business Facade Improvement Program 59.63 21 CDBG RE-1101761 Snelling Avenue Business Investment Fund 56.52 22 CDBG 17 CIB RE-1501775 Ford Site Planning 68.32 RE-5501771 East Side Home Improvement Revolving Loan Fund 73.29 8 CDBG RE-5501773 Economic Development Fund 83.85 3 CDBG RE-5501806 Home Improvement Plus 88.20 1 CDBG RE-5501867 Sparc Deferred Loan Program 62.73 16 CDBG

2008 CIB Project Proposals: Appendix A

Shading reflects changes from previous stage in the process (Dollars in thousands) All Project **CIB Committee** Mayor's Log No. Proposal Title Score TF Fin Submissions Recommendations Proposed Tentative Tentative Rank Code Total Priors RE-6600840 Vacant & Hazardous Building Demolition 9 CDBG 72.67 1,100 1,100 1,454 1.000 RE-6601753 Home Improvement Lending Program 57.76 12 CDBG RE-6601807 Invest St. Paul: Home Purchase and Rehab. Fund 64.60 15 CDBG 1.500 1.500 1,000 1,000 1.625 1.000 1.000 2.000 20 CDBG RE-6601808 Invest St. Paul: Housing Real Estate Dev. Fund 69.57 2.000 2.000 1.150 1.012 RE-6601809 Invest St. Paul: Community Collaboration for Home Ownership 70.19 13 CDBG 1,000 RE-6601810 Invest St. Paul: Commercial Corridor and Citywide Econ. Dev. 19 CDBG 1.000 RE-6601811 Invest St. Paul: Small Business Assistance Program 61.49 18 CIB RE-6601812 Invest St. Paul: Community Construction Employment Program 63.98 24 CIB 2 CDBG 1,000 RE-6601846 Neighborhood Revitalization Fund 1,000 87.58 1,000 23 CDBG RE-6601866 Solar Hot Water Demonstration Project 54.04 SU-0101888 Burns Avenue Lighting-Suburban to Ruth 53.42 40 AST n Λ MSA SU-0101897 Third Street Lighting White Bear Avenue to McKnight Road 49.07 50 AST MSA n n Λ SU-0101908 Old Hudson Road Lighting-Birmingham to McKnight 35.40 60 AST MSA SU-0201746 White Bear Avenue (Hazel Park) Bridge Improvements 23 CIB 62.73 n SU-0201903 Maryland Avenue - Phalen Village Left Turn Lanes 7 MSA 63.35 SU-0301142 South Wabasha "Green" Stairway Reconstruction 90.06 1 CIB **FED** 1,700 1,700 SU-0301747 West Winifred Street Lights 62.11 5 AST MSA SU-0401885 Earl Street Reconstruction-Mounds to Pacific 53.42 41 AST MSA SU-0401907 Old Hudson Road Lighting-Maria to Earl 42.24 57 AST MSA

2008 CIB Project Proposals: Appendix A

SU-0701900 Rice Street Lighting-University to Sycamore

Shading reflects changes from previous stage in the process (Dollars in thousands) All Project **CIB Committee** Mayor's Log No. Proposal Title Score TF Fin Tentative Submissions Recommendations Proposed Tentative Rank Code Priors Total SU-0401909 Mounds Boulevard Reconstruction - Earl to Burns 56.52 35 MSA 1,172 SU-0401916 6th Street Improvements - Maria to Sinnen 57.14 34 AST MSA 1.005 SU-0401917 East 6th Street Lighting 48.45 52 AST MSA SU-0401920 Mounds Boulevard Street Lights 50.31 47 AST MSA SU-0401944 Earl Street Bridge Enhancement 57.14 33 CIB 26 CIB SU-0501758 Payne Avenue Bridge - Lighting & Rails 60.87 36 CIB SU-0501875 Maryland Avenue at Payne Avenue - Intersection Redesign SU-0501883 Forest Street Reconstruction - Wells to Maryland 44 AST 51.55 MSA 1,730 Λ SU-0501886 Earl Street Reconstruction-York to Maryland 50.31 48 AST MSA 1,553 SU-0501895 Maryland Avenue at Arkwright Street - Intersection Redesign 54.66 37 CIB n n SU-0501904 Payne Avenue Streetscape - Phalen to Case 48.45 53 MSA SU-0501905 Payne Avenue Reconstruction and Streetscape 61.49 24 AST MSA 1,250 1,250 1,250 1,250 3 CIB SU-0601894 Wheelock Parkway Bridge No. 90396 Replacement 83.85 **FBRB** STATE SU-0601912 Rice Street Bridge 9470 Replacement 4 CIB 75.16 MNDT 1,000 1,000 1,000 1,000 RAM 1,550 1,550 1,550 SU-0601913 Rice Street and Maryland Avenue Intersection Redesign 70.81 16 MSA SU-0701873 Minnehaha Avenue Widening - Pierce Butler to Dale 49.69 49 CIB

44.72

56 AST

2008 CIB Project Proposals: Appendix A

Submitted (in 2007 process), Recommended, Proposed

All Project **CIB Committee** Mayor's Log No. Proposal Title Score TF Fin Submissions Recommendations Proposed Tentative Tentative Rank Code 2011 2012 **Priors** Total SU-0701900 Rice Street Lighting-University to Sycamore 44.72 56 AST CIB SU-0701902 Pierce Butler East Extension (Phase I) 31 FED 58.39 7.200 7.200 MSA 2,000 3,000 1,902 3,000 1,902 3,000 4,902 SU-0801899 Selby Avenue Reconstruction (Phase III) - Kent to Arundel 70.19 19 AST MSA 1,400 SU-0901898 Smith Avenue Reconstruction - W. 7th to Grand 52.80 43 AST MSA SU-1001896 Victoria Street Reconstruction-Maryland to Arlington 61.49 25 AST MSA 1.041 1.041 1.041 1.041 SU-1101763 Albert Street Bicycle Route Connection 57.76 10 CIB SU-1201849 Raymond Avenue Traffic Calming 67.08 6 CIB 1,000 SU-1201890 Bioscience/West Gate Extension Design 32.92 61 FED 1,000 MSA n SU-1301813 Marshall Avenue Median & "Green Street" Project 65.22 20 AST CIB SU-1401868 Street Light Upgrade on West Summit Avenue 50.93 46 MSA 21 CIB SU-1501752 Mississippi River Boulevard Path at Ford Bridge 62.11 SU-1501884 Edgcumbe Road Bridge No. L8804 Replacement 2 CIB 87.58 **FED** STATE CIB 1,520 SU-1700785 Wabasha Bridge Shortfall SU-1701857 Port Security Protection System 54.66 38 CIB **FEDGR** 1,968 1,968 OTHER Λ SU-1701880 Kellogg Boulevard Bridge No. 92797 and 92798 Replacement 74.53 13 CIB **FED** 3,700 3,700

2008 CIB Project Proposals: Appendix A

Submitted (in 2007 process), Recommended, Proposed

All Project **CIB Committee** Mayor's Log No. Proposal Title Score TF Fin Submissions Recommendations Proposed Tentative Tentative Rank Code 2011 2012 Total Priors SU-1701880 Kellogg Boulevard Bridge No. 92797 and 92798 Replacement 74.53 13 MSA 1,475 SU-1701910 Robert Street Stairway Replacement 74.53 14 CIB SU-5501476 3rd Street/Kellogg Bridge Streetscape Improvements 53.42 42 CIB 1.400 27 CIB SU-5501756 Forest Street Bridge - Railing and Lights 60.87 SU-5501852 Rice Street Bridge, Sidewalk, and Lighting Project 50.93 45 AST CIB 54 CIB SU-5501856 ShotSpotter Program 45.34 SU-5501869 Warner and Childs Road Bridge Intersection Study 32 CIB 58.39 n SU-5501874 Midtown Greenway - Saint Paul Extension (Phases I & II) 17 CDBG 72.05 CIB 1,213 1,213 1,213 1,134 1,701 4,857 FED 3,234 3,234 3,234 4,536 7,770 MSA SU-5501877 Lexington Bikeway and Bridges 74.53 15 CIB FED 1,070 1,070 MSA SU-5501881 Kellogg Blvd & John Ireland Blvd - Turn Lanes and Bike Lanes 59.63 29 MSA SU-5501882 Irvine Wall and Streetscape Construction 49.07 51 CIB 1,320 SU-5501892 Ayd Mill Road ROW and Hamline Bridge 54.66 39 MSA 2,000 SU-5501893 Ayd Mill Road Ramp from I-35E 55 MSA 45.34 SU-5501942 Snelling Avenue Green Street Planning 11 MSA 57.76 SU-6600816 Residential Street Vitality Paving Program CIB 74,464 SAB STRBD 11,492 11,492 11,492 11,492 21,114 11,492 11,492 11,492 11,492 11,492 57,460 SU-6600817 Local Street, Alley, Sewer & Lighting Improvements AST 2,500 1,900 PIA **STRBD** SU-6600818 Municipal State Aid Contingency MSA

2008 CIB Project Proposals: Appendix A

Submitted (in 2007 process), Recommended, Proposed

All Project **CIB Committee** Mayor's Log No. Proposal Title Score TF Fin Submissions Recommendations Proposed Tentative Tentative Rank Code Total **Priors** MSA SU-6600818 Municipal State Aid Contingency 1,500 SU-6600819 Major Sewer Repair Program SSF 1,961 2,019 1,961 2,019 3,751 1,961 2,019 2,080 6,060 6,722 SU-6600820 Sewer System Rehabilitation Program SRB 6,461 6.590 6.461 6,590 12,544 6,461 6,590 19.773 SU-6600821 Sidewalk Reconstruction Program AST 1,592 CIB PIA 2.300 ROW 1,275 STRBD 3,375 SSF 1,000 SU-6600823 Stormwater Quality Improvements Program 1,500 SU-6600824 Signal Enhancements/Traffic Channelization Program CIB SU-6600825 Signal Installation Program CIB MSA CIB SU-6600827 Traffic Calming Program SU-6600828 Pedestrian Traffic Safety Program CIB CIB SU-6601164 Railroad Crossing Safety Improvements MSA SU-6601277 Real Estate Division Design Services PIA SU-6601683 Sewer Tunnel Repair Program SRB 3,000 58 CIB SU-6601744 Traffic Devices and Signage 41.61 SU-6601834 Community Warning System 18 CIB 1,375 70.81 SU-6601876 Lighting Infrastructure Replacement Program 63.35 22 CIB SU-6601878 Citywide Lighting Improvements Program 9 CIB 58.39 SU-6601889 City Bridge Enhancement Program 59.01 30 CIB SU-6601891 Bicycle Facilities Program 56.52 12 CIB SU-6601901 Preliminary Design Program 59 CIB 39.13 SU-6601906 Safe Routes to School Program 28 CIB 60.87

2008 CIB Project Proposals: Appendix A

Submitted (in 2007 process), Recommended, Proposed

Shading reflects changes from previous stage in the process (Dollars in thousands)

	1 = 4			All Pr	oject	CIB Cor	nmittee		May	or's				
Log No. Pro	posal Title		TF Fin	Submis	ssions	Recomme	endations		Proposed	Tentative		Tentative		
		F	Rank Code	2008	2009	2008	2009	Priors	2008	2009	2010	2011	2012	Total
SU-6601906 Safe	e Routes to School Program	60.87	28 CIB	50	50	37	50	0	37	50	50	50	50	237
			FED	175	0	175	0	0	175	0	175	0	0	350
SU-6601943 Unir	nterrupted Power Supply System	61.49	8 CIB	50	0	50	0	0	50	0	0	0	0	50
SU-6601982 Park	and Library Facility Maintenance		CIB			0	0	0	1,000	0	500	500	500	2,500
SU-6601983 Tech	hnology Needs		CIB			0	0	0	o	0	500	500	500	1,500
Total:				89,651	119,824	67,318	68,255	259,024	67,632	76,318	43,315	34,915	18,571	240,751

<u>Code</u>	<u>Name</u>	<u>Type</u>
AST	Assessments	Local: Other
CA	County Aid (Ramsey County)	Local: Other
CBGC	CDBG Contingencies	Federal
CDBG	Community Development Block Grant	Federal
CIB	Capital Improvement Bonds	Local: Other
CIBIE	Capital Improvement Bond Interest Earnings	Local: General Obligation
DNR	Minnesota Department of Natural Resources	State
FBRB	Federal Bridge and RR Bonds	Federal
FED	Federal Discretionary	Federal
HRA	Housing Redevelopment Authority	Local: Other
ISTEA	ISTEA (transportation funding)	Federal
NEWISTE	Transportation Equity Act-21 (replaces ISTEA)	Federal
LCMR	Legislative Commission on Minn Resources	State
LNRP	Repayments from STAR loans	Local: Other
LTLF	Long Term Leasing	Local: Other
LVCM	State of Minnesota: Livable Communities	State
MET	Metropolitan Council	State
MNDT	MN Dept of Transportation	State
MSA	Municipal State Aid	State
MSAPRYR	Municipal State Aid - Prior Year Contingency	State
OTH	Other	Local: Other
OTRLOC	Other local funding	Local: Other
PIA	Public Improvement Aid	Local: Other
PSB	Public Safety Bonds	Local: Other
PVT	Private	Local: Other
RAM	Ramsey County	Local: Other
RCRRA	Ramsey County Regional Rail Authority	Local: Other
ROW	ROW Fund 225	Local
SAB	Special Assessment Bonds	Local: General Obligation
SAC	Sewer Availability Charge	Local: Other
SAF	Summary Abatement Fund	Local: Other
SRB	Sewer Revenue Bonds	Local: General Obligation
SRLP	Minn State Revolving Loan Program	State
SSF	Sanitary Sewer Fees	Local: Other
STARB	STAR Bonds	Local

<u>Code</u>	<u>Name</u>	<u>Type</u>
STATE	State Grants	State
STAX	City Sales Tax	Local: Other
STIE	Sales Tax Interest Earnings	Local: Other
STLN	Sales Tax Loan Repayments	Local: Other
STXCLT	City Sales Tax - Cultural Account	Local: Other
STXNBD	City Sales Tax - Neighborhood Account	Local: Other
STRBD	Street Improvement Bonds	Local
TEA21	Transportation Equity Act21	Federal
TIF	Tax Increment Financing	Local: Other
TRAST	Tree Assessment Fund Balance	Local: Other
UOFM	University of Minnesota	Local: Other

The Capital Improvement Budget (CIB) is designed to provide resources for the City's long-term capital needs, including repair and construction of sewers, streets, parks, city buildings, housing and economic development.

The budget is comprised of a variety of state, federal and local funding sources. Historically, about 45% of the funding has come from state and federal grants and aids. The remaining 55% of local funding has been largely comprised of general obligation Capital Improvement Bonds and Street Improvement Bonds. Other local sources have included assessments, fees, revenue bonds, General Fund transfers, Metropolitan Council funds, County Aid, and some private dollars.

The CIB budget is approved by the Mayor and City Council annually. It is prepared on a bi-annual basis through the Capital Improvement Budget Process (commonly referred to as the "CIB Process"). This is a unique, nationally-recognized effort to develop capital improvement priorities for the City of Saint Paul. Established over three decades ago, the process is based on the belief that citizen participation is critical in identifying and prioritizing the City's capital needs. Participating organizations include district planning councils, civic associations, community development groups, business organizations and City departments.

In January of each odd calendar year, citizen organizations and City departments prepare proposals for capital projects that encompass a wide range of public improvements. Typical proposals have requested improvements in streets, sewers, bridges, libraries, recreation centers, playground equipment, traffic flow and other public facilities and infrastructure. All improvements must have a useful life of at least 10 years.

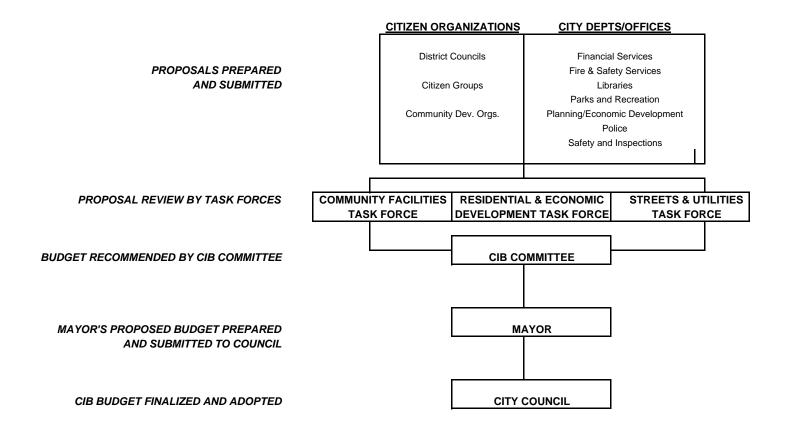
Organizations may submit proposals individually, in conjunction with other neighborhood groups, or jointly with City departments. Once all project proposals are received, City department staff prepare cost estimates and identify available financing for each project.

In Spring, special task forces comprised of representatives from each of the 17 citizen participation districts begin to review the project proposals. Projects are grouped by type, then reviewed and rated by one of the three task forces: "Community Facilities", "Streets and Utilities" and "Residential and Economic Development." When project review is completed, the task forces forward their project recommendations to the Long-Range Capital Improvement Budget (CIB) Committee that match the top-ranked proposals with available financing. By late June, the CIB Committee forwards to the Mayor recommended capital improvement budgets for the following two fiscal years. The Mayor presents his proposed capital (and operating) budgets to the City Council and citizens in mid-August.

During the fall, the City Council reviews the Mayor's proposed budgets and holds public hearings. In mid December, the Council adopts a final capital improvement budget for the next fiscal year and approves a tentative budget for the year after.

In even years, the tentative budget for the second year of the biennium generally is recommended by the CIB Committee, proposed by the Mayor and approved by the City Council. Revisions to the tentative budget are allowed for projects that satisfy one of three conditions: 1) elimination of a life/safety hazard; 2) leverage of non-city funding; or 3) coordination with other projects.

CITY OF SAINT PAUL CAPITAL IMPROVEMENT BUDGET PROCESS



2007 CIB Process Calendar

Process to establish the 2008 and 2009 Capital Improvement Budgets

KEY DATES	wно	ACTION
Thurs., Jan. 18, 2007	CITY DEPARTMENTS	Department-wide retreat to discuss CIB priorities.
Mon., Jan. 22, 2007	CITIZEN ORGANIZATIONS and CITY DEPARTMENTS	4:00 p.m. DEADLINE for submitting pages 1 and 2 of the proposal form to Office of Financial Services - Budget Section, 700 City Hall
Mon., Feb. 5	DISTRICT COUNCILS	4:00 p.m. DEADLINE for submitting task force member names to Office of Financial Services - Budget Section, Room 700 City Hall (memo requesting names to be mailed in early November, 2006.)
Mon., Feb. 12	CITY DEPARTMENTS	4:00 p.m. DEADLINE for submitting to Office of Financial Services - Budget Section, 700 City Hall, remaining pages (3-5) of the proposal form
Mon., Feb. 19	CITY BUDGET OFFICE	Distribute final list of proposals to District Councils for rating/ranking. Due April 2.
Mon. evening Feb. 26	CIB TASK FORCES	Orientation meeting on the CIB Process, the policies and rating sheet, and the roles and responsibilities of the task forces
Mon., Mar. 5- Thurs., Apr. 19	CIB TASK FORCES	Weekly meetings to review, rate and rank project proposals; make project recommendations to the CIB Committee
Mon., Apr. 2	DISTRICT COUNCILS	4:00 p.m. DEADLINE for submitting to Office of Financial Services - Budget Section, 700 City Hall, district priorities for proposals affecting their district and citywide proposals
Early May	CIB COMMITTEE	Formulate preliminary recommendations
Early June	CIB COMMITTEE	Hold public hearing on preliminary recommendations (may include Mayor's Public Hearing)
Mon., June 11	CIB COMMITTEE	Finalize recommendations (at June CIB Committee meeting)
By Thurs., June 28	CIB COMMITTEE	Transmit Recommended 2008 and 2009 Capital Improvement Budgets to the Mayor and Council
Wednesday Aug. 8 or 15	MAYOR	Presents Proposed 2008 Capital Improvement Budget and tentative 2009 CIB to City Council, along with other city budgets.
August through mid-December	CITY COUNCIL	Review proposed city budgets, hold public hearing, and adopt 2008 Capital Improvement Budget along with other city budgets and tentatively approve 2009 CIB.

2008/2009 UCIPBP PROPOSAL FORM

COMMUNITY FACILITIES & STREETS/UTILITIES TASK FORCE

Log No:	PAGE 3
Poviower	

PROPOSAL TITLE:		
Reviewer: check one response for ea	ach criterio	on
01 Level of Service - E1		COMMUNITY FACILITIES & STREETS/UTILITIES TF ONLY
This proposal (Dept. advises)	15 12 7 5	Prevents or corrects an imminent health or safety hazard in the city Brings area up to City's adopted standard or basic level of City service through new construction, or additions to existing facilities, or provision of handicap access Maintains basic services through repair or replacement of physically deteriorated or functionally obsolete facilities, or increases energy efficiency in a facility Maintains the City's support systems such as administrative offices and facilities for communication, storage, training, education, and repair or maintenance Provides above-standard services or other rehabilitation, replacement, or new construction
02 Departmental Priority - E3		ALL TASK FORCES
This proposal (Dept. finds)	10 7 3 0	Critical High Priority Moderate Priority Low Priority
03 Environment - E12		ALL TASK FORCES
This proposal (Dept. advises)	12 8 4 0	Demonstrably incorporates principles related to "green" remodeling and environmental sustainability (i.e. energy efficiency, resource efficiency, indoor environmental quality, water conservation, high performance bldg & systems, waste management, etc.) Incorporates principles related to "green" remodeling and environmental sustainability (i.e. energy efficiency, resource efficiency, indoor environmental quality, water conservation, high performance bldg & systems, waste management, etc.) Has no demonstrable effect on the environment Contributes a negative impact on the environment, both internally and externally.
04 System Integrity - E4		COMMUNITY FACILITIES & STREETS/UTILITIES TF ONLY
This proposal (Dept. advises)	1 0	Creates a linkage between existing components of a capital function Has no demonstrable impact on the integrity of components of a capital system or function Damages the integrity of a capital system by removing an important component
05 City/Dist/Small Area Approved P	lan	ALL TASK FORCES
This proposal (Dept. advises)	20 15 7 0	Demonstrably contributes to fulfilling <i>specific</i> objectives of an adopted district plan, small area plan and/or other City Council approved development plans Demonstrably contributes to fulfilling <i>general</i> objectives of an adopted district plan, small area plan and/or other City Council approved development plans Not specifically part of a duly approved plan but needed to accommodate important, unforeseen circumstances Is not part of an adopted district plan, small area plan and/or other City Council-approved development plan
07 Historic Preservation - E10		ALL TASK FORCES
This proposal (Dept. advises)	1 0	Demonstrably supports maintenance or upgrading of buildings or neighborhoods listed on the Historic Register or is deemed significant by the most recent Ramsey County buildings survey Has a neutral or indeterminate effect on historic facilities or neighborhoods Will damage or negatively impact significant historic facilities or neighborhoods
08 Bicycle/Pedestrian Access		ALL TASK FORCES
This proposal (Dept. advises)	2 1 0	Contributes to the creation, expansion and/or integration of bicycle and pedestrian access Has a neutral or indeterminate effect on bicycle and pedestrian access Will eliminate, reduce, or limit space for bicycle and pedestrian access
12 Operating Budget Impact - E13		ALL TASK FORCES
Proposal will (Dept. advises)	20 15 10 5 0	Provide a significant decrease in City operating and/or maintenance expenses Provide a small decrease in City operating and/or maintenance expenses Have a neutral or indeterminate effect on City operating and/or maintenance expenses Creates a small increase in City operating and/or maintenance expenses Creates a significant increase in City operating and/or maintenance expenses
13 Grants & Private Investment - E1	15/16	ALL TASK FORCES
Proposal will (Dept. advises)	8 4 0	Leverage committed public or private capital or grant dollars in a ratio of more than 2:1 after deducting five-year operating/maintenance cost increases from the public/private investment or grant portion Leverage committed public or private capital or grant dollars in a ratio between 1:1 and 2:1 after deducting five-year operating/maintenance cost increases from the public/private investment or grant portion Not leverage public or private investment or grant dollars, or leverage at a less than 1:1 ratio

Ratio of public/private/grant funding to City funding:

46

2008/2009 UCIPBP PROPOSAL FORM COMMUNITY FACILITIES & STREETS/UTILITIES TASK FORCE

Log No:	PAGE 4
Paviewar:	

_	^	•	~ ^		T1T	LE:
ᇊ	Uľ	-0	SА	_		LE:

^{***}Reviewer: check one response for each criterion***

14 Acquisition		ALL TASK FORCES
This proposal (Dept. advises)	6 3 0	Does not require acquisition or requires acquisition that will result in an increase in the City tax base Requires acquisition, but does not affect the City tax base Requires acquisition that removes property from the City tax base
15 Service Impact		ALL TASK FORCES
The impact is (Dept. advises)	6 4 2	Broad: service to significant numbers of people city-wide* Moderate: many people served** Limited: few people served***

^{*} Includes users of Parks & Rec. facilities designated as "city-wide" in the adopted Parks & Rec. plan; central City admin. Buildings; streets and bridges with average daily traffic volume over 20,000; rehab/loan programs serving numerous applicants (50+ for citywide programs, 20+ for neighborhood programs)

12 Operating Budget Impact - E 13 (continued)

FTE Increase/Decrease (x\$1000)	2008	2009	2010	2011	2012
Service Contract Cost					
Other Cost					
Operating/Maintenance Expense					
FTE Salary Cost Including Fringes					
FTE Employee Count					

Other Eligible Financing Sources For This Project/Program

Other Eligible Financing Sources	2008		20	09	
(dollar amounts in thousands)	Total Funding	Substituting For	Total Funding	Substituting For	

^{**} Includes users of community recreation centers; streets and brides with average daily traffic volume of 5,000-20,000; non-central City admin. Buildings; fire stations; rehab/loan programs serving moderate numbers of applicants (25-49 for citywide programs, 10-19 for neighborhood programs)

^{***} Includes users of neighborhood and seasonal recreation facilities; passive parks; streets and bridges with an average daily traffic volume less than 5,000; rehab/loan programs serving small numbers of applicants (1-24 for citywide programs, 1-9 for neighborhood programs)

2008/2009 UCIPBP PROPOSAL FORM	Log No:	PAGE 3
RESIDENTIAL AND ECONOMIC DEVELOPMENT TASK FORCE	Reviewer:	

PROPOSAL IIILE:			
Reviewer: check one response for ea	ich cr	iterio	on
02 Departmental Priority - E3			ALL TASK FORCES
This proposal	10		Critical
(Dept. finds)	7		High Priority
	3		Moderate Priority
	0		Low Priority
03 Environment - E12			ALL TASK FORCES
	12		Demonstrably incorporates principles related to "green" remodeling and environmental sustainability (i.e. energy efficiency, resource efficiency, indoor environmental quality, water conservation, high performance bldg & systems, waste management, etc.)
This proposal (Dept. advises)	8		Incorporates principles related to "green" remodeling and environmental sustainability (i.e. energy efficiency, resource efficiency, indoor environmental quality, water conservation, high performance bldg & systems, waste management, etc.)
	0		Has no demonstrable effect on the environment
05 City/Dist/Small Area Approved D			Contributes a negative impact on the environment, both internally and externally. ALL TASK FORCES
05 City/Dist/Small Area Approved Pl	an		
This proposal	20		Demonstrably contributes to fulfilling specific objectives of an adopted district plan, small area plan and/or other City Council approved development plans
(Dept. advises)	15		Demonstrably contributes to fulfilling <i>general</i> objectives of an adopted district plan, small area plan and/or other City
	7		Council approved development plans Not specifically part of a duly approved plan but needed to accommodate important, unforeseen circumstances
	0		Is not part of an adopted district plan, small area plan and/or other City Council-approved development plan
06 Housing - E8			RESIDENTIAL AND ECONOMIC DEVELOPMENT TF ONLY
			Demonstrably supports maintenance and/or upgrading of the city's existing housing stock; improves deficient housing;
This proposal	6		or generates new, affordable housing consistent with the character of the neighborhood
(Dept. advises)	3		Has a neutral or indeterminate effect on housing
	0		Conflicts with the provision of sound housing
07 Historic Preservation - E10			ALL TASK FORCES
	2		Demonstrably supports maintenance or upgrading of buildings or neighborhoods listed on the Historic Register or is
This proposal (Dept. advises)	1		deemed significant by the most recent Ramsey County buildings survey Has a neutral or indeterminate effect on historic facilities or neighborhoods
(20)	0		Will damage or negatively impact significant historic facilities or neighborhoods
09 Pievolo/Pedestrien Assess			ALL TASK FORCES
08 Bicycle/Pedestrian Access			
This proposal (Dept. advises)	2		Contributes to the creation, expansion and/or integration of bicycle and pedestrian access
(Dept. auvises)	0		Has a neutral or indeterminate effect on bicycle and pedestrian access Will eliminate, reduce, or limit space for bicycle and pedestrian access
09 Job Creation - E10			RESIDENTIAL AND ECONOMIC DEVELOPMENT TF ONLY
This proposal (Dept. advises)	5		Demonstrably supports the creation or retention of jobs for Saint Paul residents
(Dept. auvises)	3		Has a neutral or indeterminate impact on job creation and/or retention Demonstrably decreases the availability of jobs
40.5	U		
10 Business Investment - E11			RESIDENTIAL AND ECONOMIC DEVELOPMENT TF ONLY
This proposal	6		Demonstrably stimulates new business investment in Saint Paul
(Dept. advises)	3		Has a neutral or indeterminate impact on business investment in Saint Paul
	0		Will demonstrably inhibit new business development in Saint Paul
12 Operating Budget Impact - E13			ALL TASK FORCES
	20		Provide a significant decrease in City operating and/or maintenance expenses
Proposal will (Dept. advises)	15 10		Provide a small decrease in City operating and/or maintenance expenses
(Dept. auvises)	5		Have a neutral or indeterminate effect on City operating and/or maintenance expenses Creates a small increase in City operating and/or maintenance expenses
	0		Creates a significant increase in City operating and/or maintenance expenses
13 Grants & Private Investment - E1			ALL TASK FORCES
13 Grants & Frivate Investment - E1:	J/ 10		
	8		Leverage committed public or private capital or grant dollars in a ratio of more than 2:1 <i>after</i> deducting five-year operating/maintenance cost increases from the public/private investment or grant portion Leverage committed public or private capital or grant dollars in a ratio between 1:1 and 2:1 <i>after</i> deducting five-year
Proposal will (Dept. advises)	4		operating/maintenance cost increases from the public/private investment or grant portion
(· p · · · · · · · · · · ·)	0		Not leverage public or private investment or grant dollars, or leverage at a less than 1:1 ratio

Ratio of public/private/grant funding to City funding:

2008/2009 UCIPBP PROPOSAL FORM	Log No:	PAGE 4
RESIDENTIAL AND ECONOMIC DEVELOPMENT TASK FORCE	Reviewer:	

\neg	\sim	\sim	 TIT	

Reviewer: check one response for each criterion

14 Acquisition		ALL TASK FORCES
14 Acquisition		ALL PACK TOROLD
This proposal (Dept. advises)		Does not require acquisition or requires acquisition that will result in an increase in the City tax base Requires acquisition, but does not affect the City tax base
	0	Requires acquisition that removes property from the City tax base
15 Service Impact		ALL TASK FORCES
The impact is (Dept. advises)	6 4	Broad: service to significant numbers of people city-wide * Moderate: many people served**
	2	Limited: few people served***

12 Operating Budget Impact - E 13 (continued)

FTE Increase/Decrease (x\$1000)	2008	2009	2010	2011	2012
Service Contract Cost					
Other Cost					
Operating/Maintenance Expense					
FTE Salary Cost Including Fringes					
FTE Employee Count					

Other Eligible Financing Sources For This Project/Program

Other Eligible Financing Sources	le Financing Sources 2008		2009		
(dollar amounts in thousands)	Total Funding	Substituting For	Total Funding	Substituting For	

^{*} Includes users of Parks & Rec. facilities designated as "city-wide" in the adopted Parks & Rec. plan; central City admin. Buildings; streets and bridges with average daily traffic volume over 20,000; rehab/loan programs serving numerous applicants (50+ for citywide programs, 20+ for neighborhood programs)

^{**} Includes users of community recreation centers; streets and brides with average daily traffic volume of 5,000-20,000; non-central City admin. Buildings; fire stations; rehab/loan programs serving moderate numbers of applicants (25-49 for citywide programs, 10-19 for neighborhood programs)

^{***} Includes users of neighborhood and seasonal recreation facilities; passive parks; streets and bridges with an average daily traffic volume less than 5,000; rehab/loan programs serving small numbers of applicants (1-24 for citywide programs, 1-9 for neighborhood programs)

Project Index

6th Street Improvements - Maria to Sinnen	88	Hancock Play Area	58
Albert Street Bicycle Route Connection	96	Harriet Island Regional Park TEA 21 Match	44
Arlington Recreation / Merrick Community Center	48	Highland Pool and Bath House Renovation	59
Asphalt Restoration & Replacement Program	67	Holly Tot Lot	53
Ayd Mill Road Ramp from I-35E	105	Home Improvement Lending Program	76
Baker Play Area	46	Home Improvement Plus	74
Bicycle Facilities Program	121	Invest St. Paul: Home Purchase and Rehab Fund	77
Bond Sale Costs	36	Invest St. Paul Housing Real Estate Dev. Fund	78
Bruce Vento Nature Sanctuary Stair Connection	47	Jimmy Lee Rec Center/Oxford Pool Redevel.	52
Central District Patrol Station	83	Kellogg Blvd. Bridge 92797 & 92798 Replacement	100
Children's Outdoor Play Area Improvements	66	Kellogg & John Ireland-Turn Lanes & Bike Lanes	104
CIB Contingency	37	Lexington Bikeway and Bridges	103
City Sales Tax	39	Lighting Improvements Program (citywide)	120
Citywide Capital Maintenance Program	38	Local Street, Alley, and Lighting Improvements	108
Invest St. Paul: Comm. Corridor & Citywide Econ. Dev.	80	Maryland Ave - Phalen Village Left Turn Lanes	85
Invest St. Paul: Comm. Collaboration/Homeownership	79	Midtown Greenway-St. Paul Extension	102
Community Warning System	35	Municipal State Aid Contingency	109
Como Park Aquatic Facility	56	National Great River Park Master Plan	62
Como Woodland Outdoor Classroom	57	Neighborhood Revitalization Fund	82
East Side Home Improvement Loans	72	Outdoor Court Restoration Program	63
Economic Development Fund	73	Palace Recreation Center Renovation/Addition	54
Edgcumbe Road Bridge 8804 Replacement	98	Parks & Library Facility Maintenance	68
Fire Station 1 and 10 and HQ	34	Parks & Rec Grant Prep/Prelim. Design	64
Fitzgerald Park	60	Payne Avenue Reconstruction & Streetscape	89
Frogtown Facelift Rehab. Loan Program	70	Pedestrian Traffic Safety Program	117
Frogtown Flexible Fund for Housing Development	71	Phalen Arcade Park	61
Furness Linear Park Extension	45	Phalen Park Historic Arch Bridge Restoration	49
Hamline Hague Tot Lot/Sitework	43	Pierce Butler East Extension-Phase I	93

Project Index

Railroad Crossing Safety Improvements	118
Raymond Avenue Traffic Calming	97
Real Estate Design Services	119
Residential Street Vitality Program (RSVP)	107
Rice and Maryland Intersection Redesign	92
Rice Street Bridge 9470 Replacement	91
Riverview Commercial Club Site Reconstruction	69
Robert Street Stairway Replacement	101
Safe Routes to School Program	122
Selby Avenue Reconstruction - Kent to Arundel	94
Sewer Repair Program	110
Sewer System Rehabilitation Program	111
Sidewalk Reconstruction Program	112
Signal Enhancements/Traffic Channelization	114
Signal Installation Program	115
Invest St. Paul: Small Business Asst. Program	81
Snelling Ave. Green Street Planning	106
South Wabasha "Green" Stairway Reconstruction	86
SPARC Deferred Loan Program	75
St. Clair Play Area	55
Stormwater Quality Improvement Program	113
Technology Needs	42
Traffic Calming Program	116
Transfers to Debt Service Fund	41
Tree Planting	65
Trillium Site Development	50

Uninterrupted Power Supply System	84
Vacant and Hazardous Building Demolition	123
Victoria Reconstruction-Maryland to Arlington	95
Wabasha Bridge Shortfall	99
West Minnehaha Play Area	51
West Winifred Street Lights	87
Wheelock Parkway Bridge #90396	90

Prepared By:

City of Saint Paul

Office of Financial Services - Budget Section 700 City Hall, 15 West Kellogg Boulevard Saint Paul, MN 55102-1658 651-266-8800

Matt Smith, Director of Financial Services Dede Demko, Senior Budget Analyst John McCarthy, Budget Assistant

http://www.ci.stpaul.mn.us/depts/ofs/cib