

City Hall Annex, 25 West 4th Street, Suite 1300 Saint Paul, MN 55102 Tel: 651-266-6565

Transportation Committee of the Planning Commission

Monday, August 23, 2021, 4:30 p.m. – 6:00 p.m.

Remote meeting

1. Rice Street Visioning Study – Nick Fischer (Ramsey County), 40 minutes

NOTE TO COMMITTEE MEMBERS AND MEMBERS OF THE PUBLIC: The chair of the Planning Commission has determined that it is not practical nor prudent for the Planning Commission and its Committees to meet in-person or pursuant to Minnesota Statutes, Section 13D.02. In light of the COVID-19 health pandemic, it is not feasible for any member of Transportation Committee to be present at the regular location, and all members of the Transportation Committee will attend this meeting by telephone or other electronic means. It is also not feasible for members of the public to attend the meeting at its regular location due to the health pandemic and emergency. Accordingly, no meeting will be held in the 13th Floor Conference Room in City Hall Annex at 25 W. 4th Street in the City of Saint Paul.

Members of the public may monitor this meeting remotely the following ways:

Join on your computer or mobile app (in Microsoft Teams)

Click here to join the meeting

Or call in (audio only) (612) 315-7905, Phone Conference ID: 612 928 00#

Any presentation slides will be posted (as PDFs) to bit.ly/StPaulTC prior to the meeting.

Upcoming Transportation Committee Meetings

- September 20 (no meeting September 6 due to holiday)
- October 4

Meetings are open to the public. Additional time may be allocated for comments or further discussion at the discretion of the Chair. Meetings may be cancelled if there is not a quorum expected, or if there are no agenda items. For additional information on the Transportation Committee of the Planning Commission, please visit our website at bit.ly/StPaulTC or contact Bill Dermody@ci.stpaul.mn.us or 651-266-6617.

CITY OF SAINT PAUL MELVIN CARTER, MAYOR

AN AFFIRMATIVE ACTION & EQUAL OPPORTUNITY EMPLOYER

STPAUL.GOV

Transportation Committee Staff Report for Projects
Committee date: August 23, 2021
Project Name: Rice St visioning study
Geographic Scope: Pennsylvania to Wheelock
Project Contact: Nick Fischer, P.E. <u>Nicklaus.fischer@co.ramsey.mn.us</u>
Project Webpage: https://www.ramseycounty.us/residents/roads-transportation/future-road-projects/future-road-construction-projects/rice-street-visioning-study
Project Description: The study will define a community-driven vision for Rice Street. The purpose of the Rice Street Visioning Study is to:
Promote economic growth and community investment while maintaining and providing business opportunities. Create an inviting environment. Enhance pedestrian and bicyclist safety. Maintain and augment transit service. Continue to increase vehicle safety.
Project Stage & General Timeline: 3 Design Concepts are out for public feedback
Public Hearing Date & Location: n/a
Cost & Primary Funding Source(s): CSAH funds
<u>Transportation Committee Role</u> :
$\hfill\Box$ Inform project scope & approach $\hfill \boxtimes$ Inform design $\hfill \square$ Inform implementation
☐ Make recommendation
Explanation Present 3 design concepts for committee feedback

Attachments include: none

Project Goals

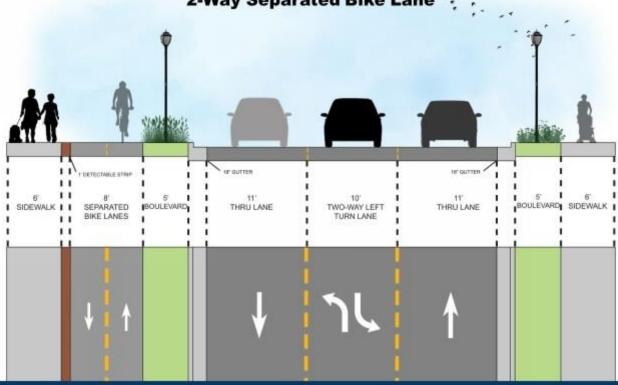
Rice Street between Wheelock and Pennsylvania

- Layout and Implementation plan
- Final Layout next 1-2 months
- Pick section to reconstruct in 2023
- Potential to mill and overlay or restripe roadway in short term



Concept A

3-Lane Roadway, 2-Way Separated Bike Lane

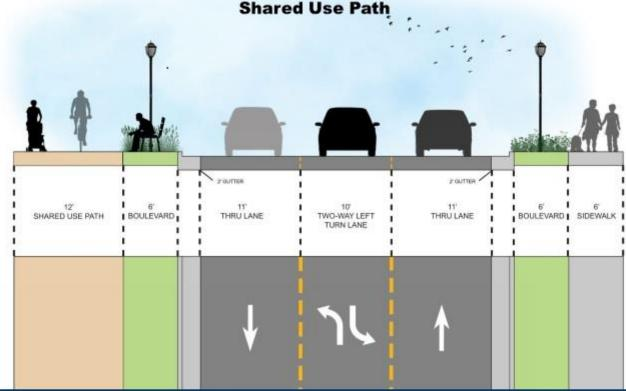


Key elements

- 3-lane roadway with 11' thru lanes and a 10' turn lane
- · 6-footsidewalks, 5-foot boulevards
- · Two-way 8-foot separated bike lane

Concept B

3-Lane Roadway, Shared Use Path

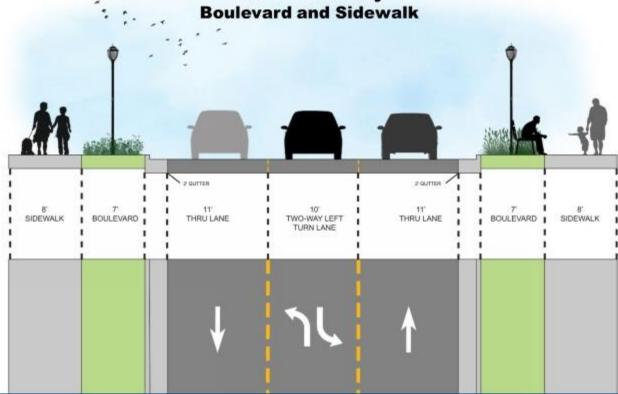


Key elements

- · 3-lane roadway with 11' thru lanes and a 10' turn lane
- · 6-foot sidewalk, 6-foot boulevards
- · 12-foot shared use side path

Concept C

3-Lane Roadway



Key elements

- · 3-lane roadway with 11' thru lanes and a 10' turn lane
- · 8-foot sidewalks, 7-foot boulevards