


# **Option A:** Kellogg Blvd to 4<sup>th</sup> St






**ROBERT STREET RECONSTRUCTION PROJECT** 

#### **Option A:** 4<sup>th</sup> St to 5<sup>th</sup> St





## **Option A:** 4<sup>th</sup> St to 5<sup>th</sup> St Parking






#### **Option A:** 5<sup>th</sup> St to 6<sup>th</sup> St






## **Option A:** 5<sup>th</sup> St to 6<sup>th</sup> St Existing






## **Option A:** 6<sup>th</sup> St to 7<sup>th</sup> Pl






#### **Option A:** 7<sup>th</sup> Pl to 7<sup>th</sup> St



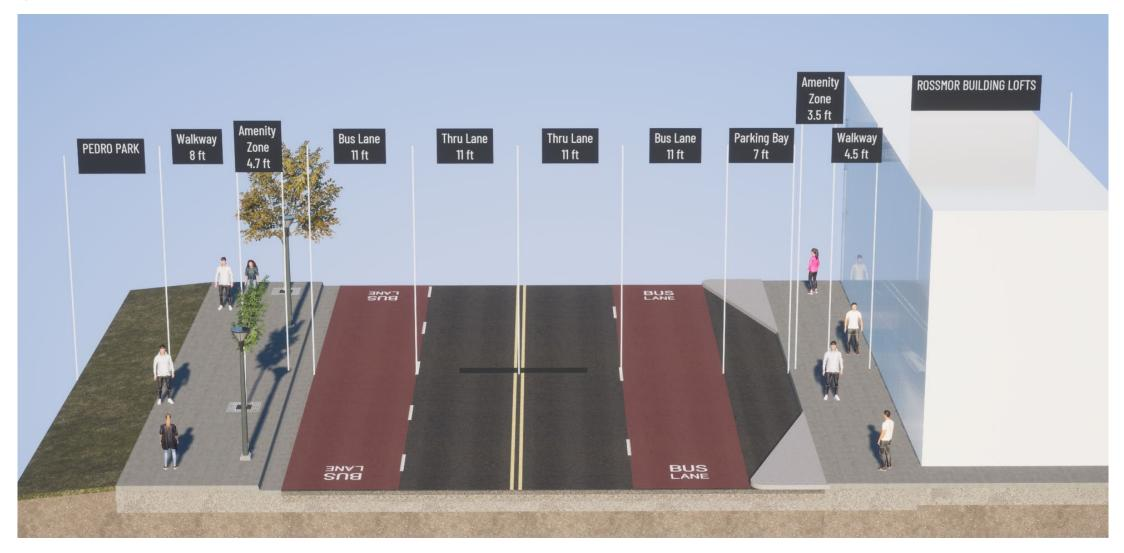


#### **Option A:** 7<sup>th</sup> St to 9<sup>th</sup> St






#### **Option A:** 9<sup>th</sup> St to 10<sup>th</sup> St





## **Option A:** 10<sup>th</sup> St to 11<sup>th</sup> St





# **Option B:** Kellogg Blvd to 4<sup>th</sup> St





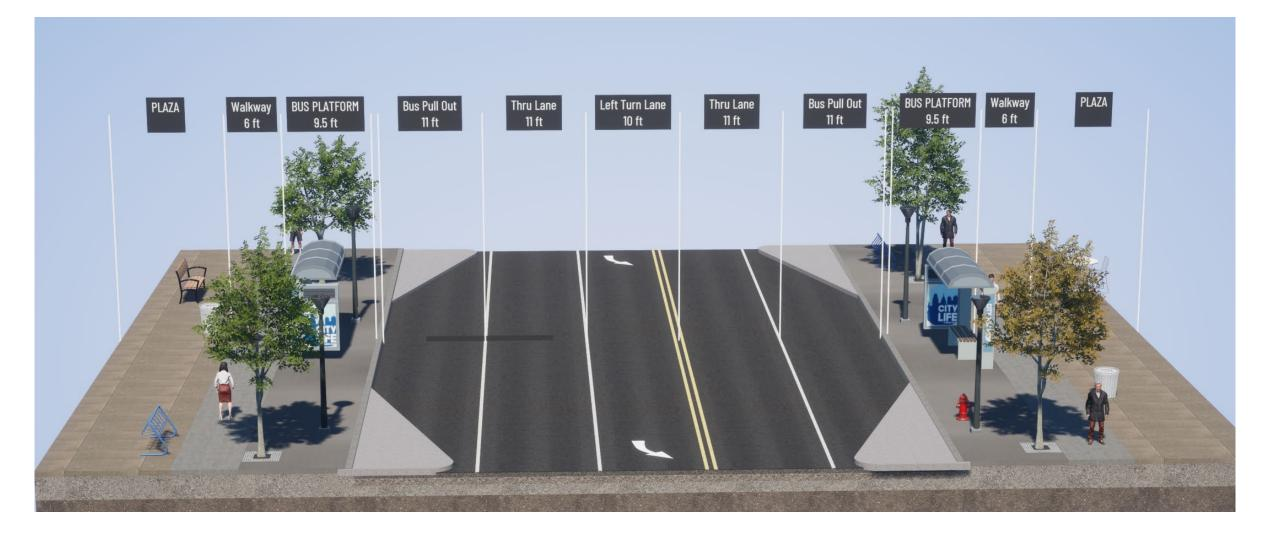
**ROBERT STREET RECONSTRUCTION PROJECT** 

## **Option B:** 4<sup>th</sup> St to 5<sup>th</sup> St






## **Option B:** 5<sup>th</sup> St to 6<sup>th</sup> St






## **Option B:** 6<sup>th</sup> St to 7<sup>th</sup> Pl





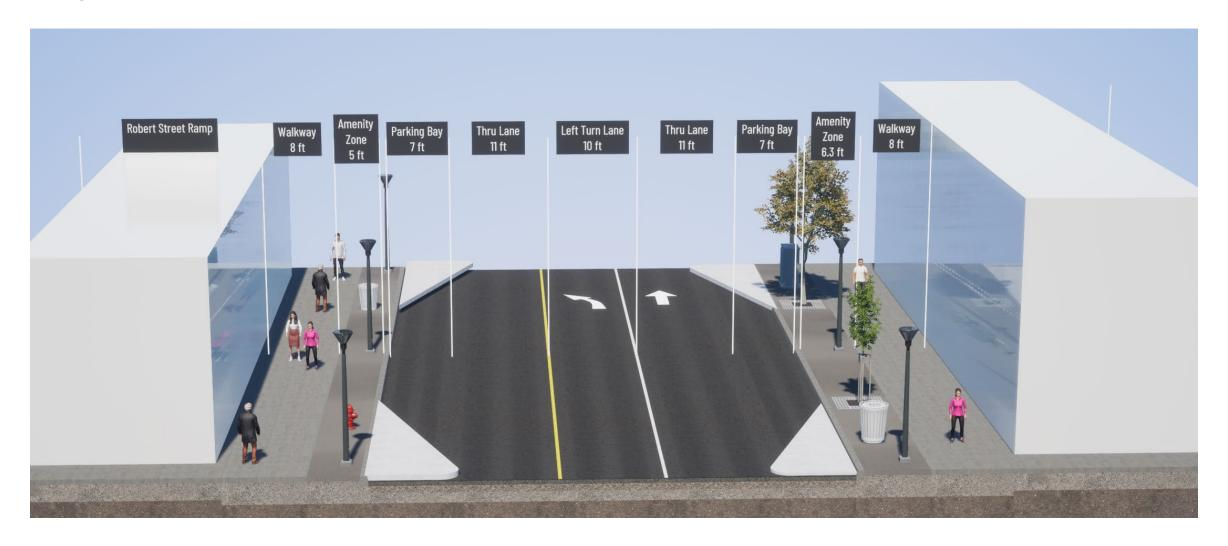
**ROBERT STREET RECONSTRUCTION PROJECT** 

## **Option B:** 7<sup>th</sup> Pl to 7<sup>th</sup> St





## **Option B:** 7<sup>th</sup> St to 9<sup>th</sup> St






## **Option B:** 9<sup>th</sup> St to 10<sup>th</sup> St





## **Option B:** 10<sup>th</sup> St to 11<sup>th</sup> St





# **Option C:** Kellogg Blvd to 4<sup>th</sup> St






#### **Option C:** 4<sup>th</sup> St to 5<sup>th</sup> St



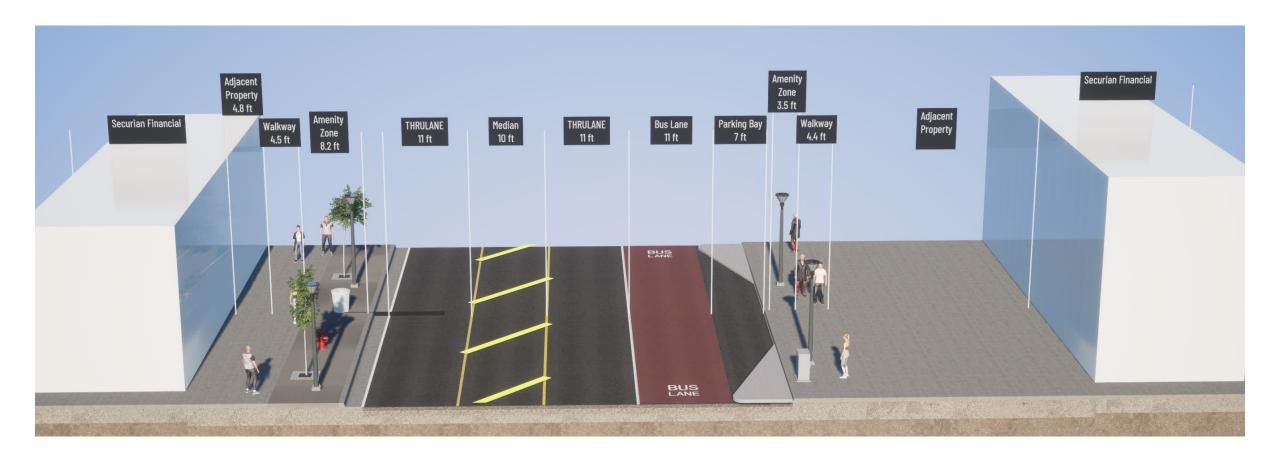


#### **Option C:** 5<sup>th</sup> St to 6<sup>th</sup> St





## **Option C:** 6<sup>th</sup> St to 7<sup>th</sup> Pl





## **Option C:** 7th Pl to 7<sup>th</sup> St





## **Option C:** 7th St to 9<sup>th</sup> St





#### **Option C:** 9<sup>th</sup> St to 10<sup>th</sup> St





#### **Option C:** 10<sup>th</sup> St to 11<sup>th</sup> St

