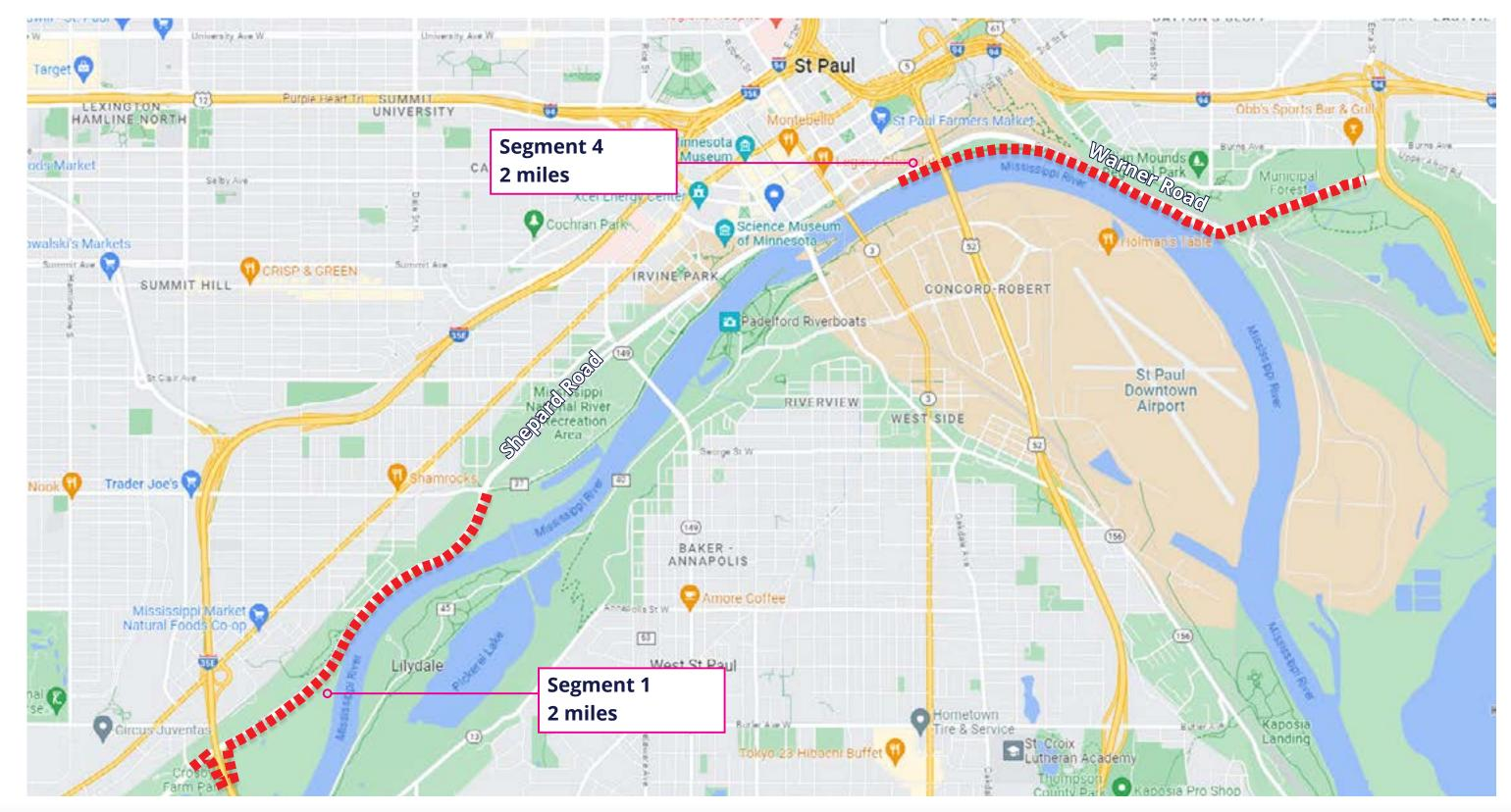






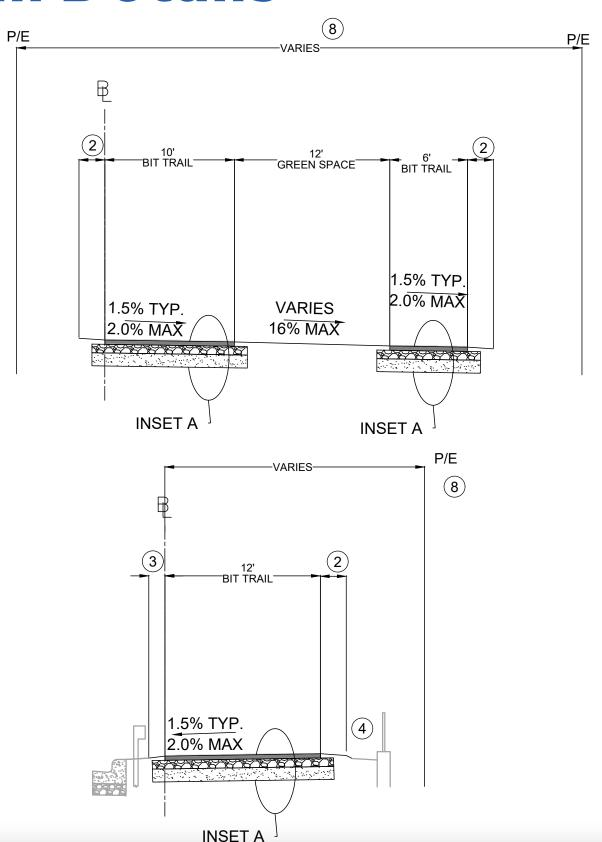
Trail Overview







Trail Details



Separated Trails

10' Two-way bike trail 5' Two-way pedestrian trail

Combined Trails

12' Two-way trail for bicyclists and pedestrians

Other conditions


Some sections of trail will be no less than 10' where conditions (guardrail, slopes, etc) don't permit wider trails

Section of trail along Shepard Road will be a 12' combined trail to eliminate fencing requirement.





Trail - Highlight areas



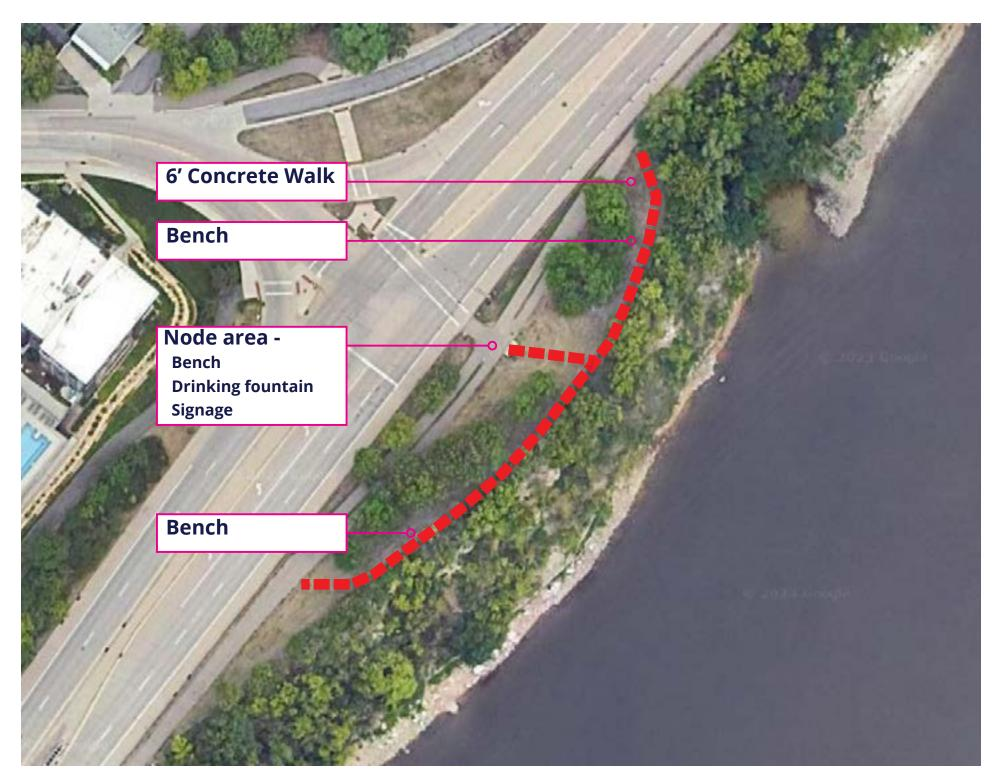
35E underpass

Add lighting in tunnel

Remove excess pavement - restore with turf and add trees



Trail - Highlight areas



Otto Avenue

Add 6' concrete walk around greenspace

Selective clearing for views

Benches

Replace drinking fountain

Interpretive signage

Additional tree planting

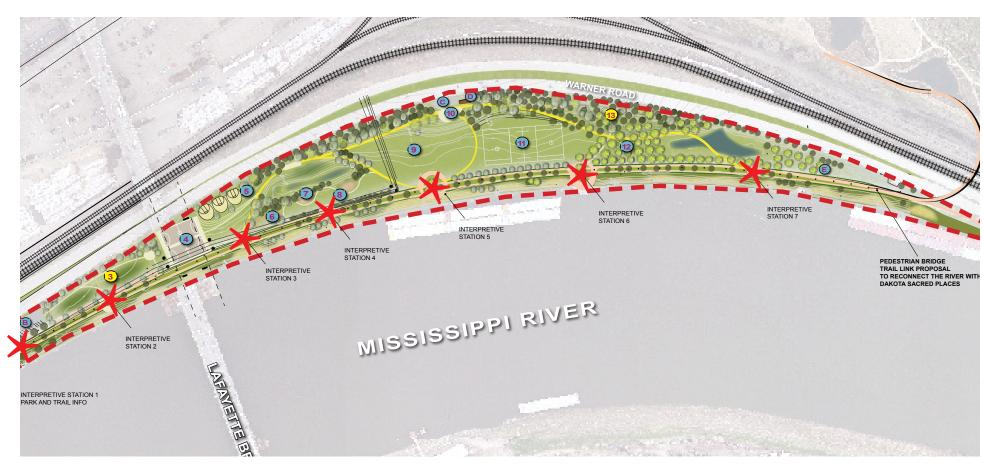
Update APS signal at Shepard/Otto

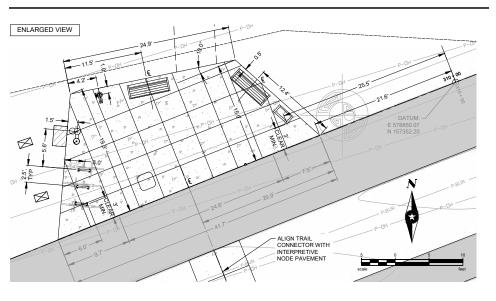
Evaluating bumping out curb to shorten pedestrian crossing

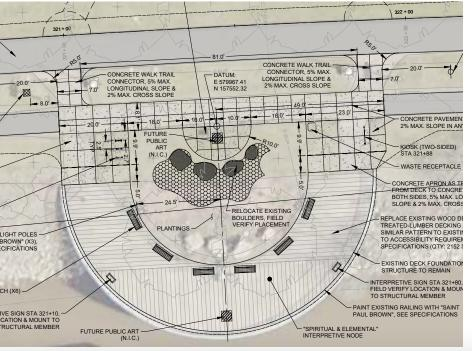




Trail - Highlight areas







Lower Landing

Add Nodes

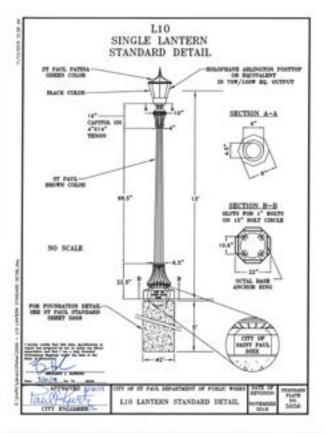
- Benches
- Bike racks
- Interpretive signage
 - + Park overview
 - + Community
 - + Transportation
 - + River/water
 - + Spirituality
 - + Geology
 - + Ecology

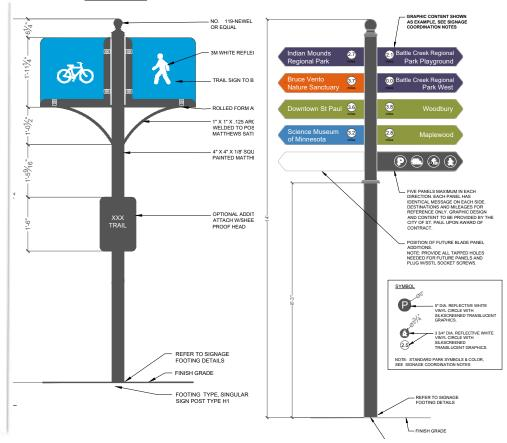
Additional tree planting

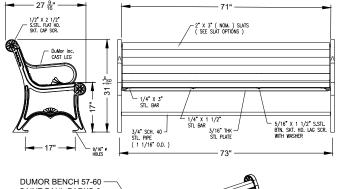


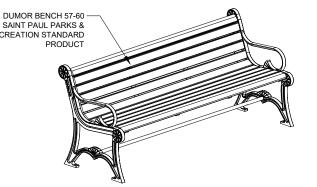


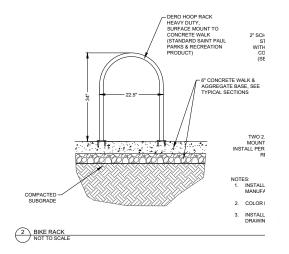
Trail Amenities

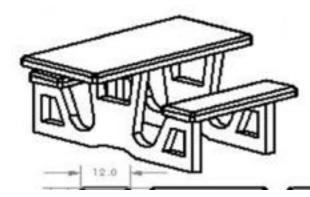












Amenities

Lighting

- Standard St. Paul Pathway lighting
- High Access Hand Hole to reduce likelihood of wire theft

Signage

- Trail signs
- Trail directional signs
- Interpretive signage

Benches

 Standard park bench with metal ends and recycled slats

Bike racks

Hoop racks

Picnic Tables

Standard Park concrete picnic table

Drinking Fountains

Landscaping









